

Board of Adjustment Staff Report

Meeting Date: December 3, 2020

Agenda Item: 9J

SPECIAL USE PERMIT CASE NUMBER: WSUP20-0020 (Lakeshore Grading)

BRIEF SUMMARY OF REQUEST: To allow for a driveway to traverse a slope of thirty

(30) percent or greater (steeper), and to vary grading

standards.

STAFF PLANNER: Chris Bronczyk

775.328.3612

cbronczyk@washoecounty.us

CASE DESCRIPTION

For possible action, hearing, and discussion to approve a special use permit to allow for a driveway to traverse a slope of thirty (30) percent or greater, and to construct a permanent earthen structure greater than 4.5 feet in height within the required front yard setback. The proposal is also requesting to vary standards found in Washoe County Code (WCC) Section 110.438.45 (a) to allow slopes in excess of, or steeper than, three horizontal to one vertical (3:1) and WCC Section 110.438.45 (d) to allow retaining walls taller than and one-half (4.5) feet within the front yard setback.

Applicant/Property Owner: Aqua Verde Investment

Group, LLC

Location: 447 Lakeshore

Boulevard

APN: 123-250-07 Parcel Size: 1.19 Acres

Master Plan: Suburban Residential

(SR)

Regulatory Zone: Medium Density

Suburban (MDS)

Area Plan: Tahoe Area

Citizen Advisory Board: Incline Village / Crystal

Bay

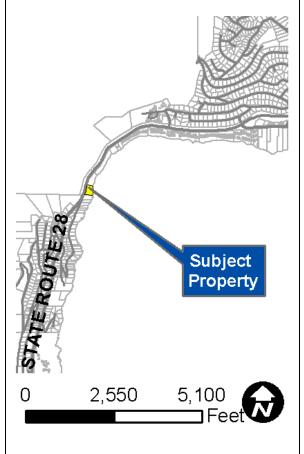
Development Code: Authorized in Article 810,

Special Use Permits; Article 438, Grading

Standards

Commission District: 1 – Commissioner

Berkbigler



STAFF RECOMMENDATION

APPROVE WITH CONDITIONS DENY

POSSIBLE MOTION

I move that, after giving reasoned consideration to the information contained in the staff report and information received during the public hearing, the Washoe County Board of Adjustment approve with conditions Special Use Permit Case Number WSUP20-0020 for Aqua Verde Investment Group, LLC, having made all five findings in accordance with Washoe County Code Section 110.810.30:

(Motion with Findings on Page 11)

Staff Report Contents

Special Use Permit	3
Project Evaluation	5
Incline Village/Crystal Bay Citizen Advisory Board (IV/CB CAB)	9
Reviewing Agencies	9
Recommendation	11
Motion	11
Appeal Process	11
Exhibits Contents	
Conditions of Approval	Exhibit A
Engineering and Capitol Projects Memo	Exhibit B
NLTFPD Memo	Exhibit C
NLTFPD Comments	Exhibit D
Health District Memo	Exhibit E
Washoe-Storey Conservation District Memo	Exhibit F
NDOT Memo	Exhibit G
Applicant CAB Memo	Exhibit H
Project Application	Exhibit I

Special Use Permit

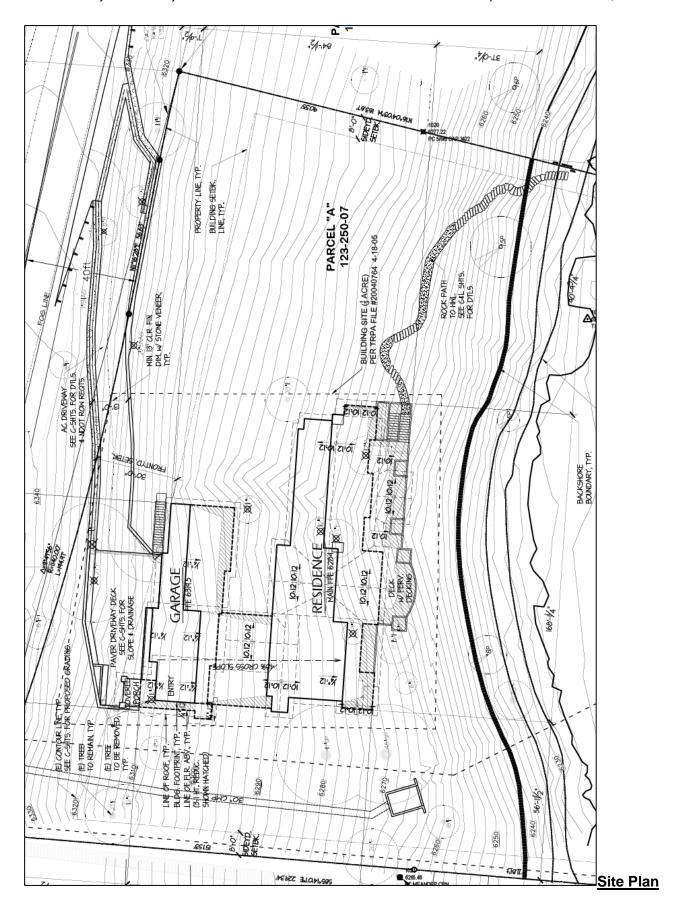
The purpose of a special use permit is to allow a method of review any potential harmful impacts on adjacent properties or surrounding areas for uses that may be appropriate within a regulatory zone; and to provide a procedure whereby such uses might be permitted by further restricting or conditioning so as to mitigate or eliminate possible adverse impacts. If the Board of Adjustment grants an approval of the special use permit, that approval is subject to conditions of approval. Conditions of approval are requirements that need to be completed during different stages of the proposed project. Those stages are typically:

- Prior to permit issuance (i.e. a grading permit, a building permit, etc.)
- Prior to obtaining a final inspection and/or a certificate of occupancy on a structure
- Prior to the issuance of a business license or other permits/licenses
- Some conditions of approval are referred to as "operational conditions." These
 conditions must be continually complied with for the life of the business or project.

The conditions of approval for Special Use Permit Case Number WSUP20-0020 are attached to this staff report and will be included with the action order, if approved.

The subject property is designated as Medium Density Suburban (MDS). The proposed grading, an area of approximately 19,713 square feet, with 150 cubic yards of cuts and 316 cubic yards of fill to facilitate the construction of a driveway and a new single-family residence. The driveway traversing 30% or greater slopes. Also, the grading improvements will require the fill material resulting in the construction of an earthen structure larger than 4.5 feet tall within the front yard setback requiring a special use permit. For these reasons, the applicant is seeking approval of this SUP from the Board of Adjustment.

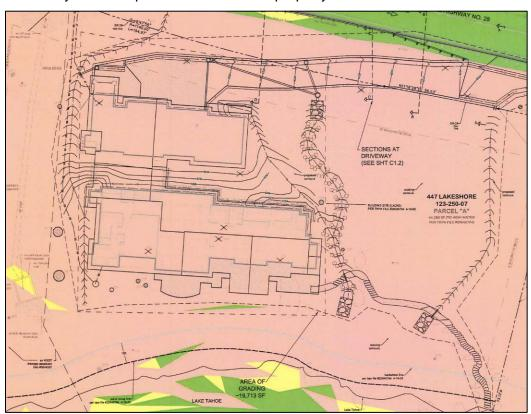
Additionally, the SUP ordinance allows the Board of Adjustment to vary code provisions in conjunction with the approval process per WCC 110.810.20(e). The applicant is seeking to vary certain grading requirements. The Board of Adjustment will also be ruling on these requests.



Project Evaluation

The applicant is proposing to construct a driveway traversing 30% or greater slopes. The subject parcel is 1.19 acres and has a regulatory zone of Medium Density Suburban (MDS), the site is currently vacant. The site contains numerous large shrubs, trees, and native vegetation. The proposed grading on the site meets the major grading requirements as set forth in WCC Article 438, Grading, specifically WCC 110.438.35 (3) Any driveway or road that traverses any slope of thirty (30) percent or greater (steeper); and WCC 110.438.35 (4) Grading to construct a permeant earthen structure greater than four and one-half (4.5) feet in height within the required front yard setback. The application is also asking to vary several standards of Article 438 as described in detail further in this staff report. The proposed grading will disturb an area of approximately 19,713 square feet, with 150 cubic yards of cut and 316 cubic yards of fill. Most of the graded area will be covered by impervious surfaces such as the paved driveway or the footprint of the proposed residence; however, grading will result in fill material resulting in the creation of a permanent earthen structure greater than 4½ feet within the front yard setback.

The parcel is a lakefront property, situated on steep slopes in Crystal Bay. Due to the parcel, and proposed location of the residence being below the roadway, and the proposed driveway having to traverse the fill slopes associated with the roadway, the driveway is required to traverse slopes of greater than 30%. It is staff's opinion that due to the constraints on this property, this special use permit is necessary to develop a residence on this property.



Slope Map Green = 0-15%; Yellow = 15-30%; Red = 30% or Greater Slope)

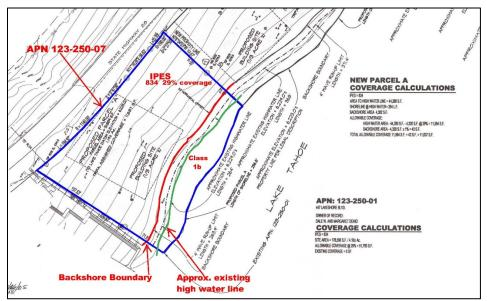
In addition to the slope map provided, which shows a significant portion of the site in red, which indicates 30% or greater slopes; The applicant provided a list of reasons on what dictated the building placement thereby necessitating the driveway to traverse slopes greater than 30%. These reasons are listed below:

- The building was positioned within the TRPA established building site.
- The building was positioned outside the designated Backshore Boundary.
- The building was positioned on the natural bench that is somewhat flatter.

- Maintaining the maximum allowed driveway slope to the building site from State Route 28 highway grade.
- Tahoe Regional Planning Agency (TRPA) building height restrictions the maximum building height elevation sets the driveway elevation.
- TRPA scenic regulations from Lake Tahoe and State Route 28 lowering the garage roof height to not be visible from State Route 28. Utilizing existing trees on the lakeside for scenic mitigation.
- The building was positioned to limit excessive tree removal and to retain the largest mature trees
- The required building setbacks.
- The existing NDOT easement for a highway storm drain and outlet structure.

Due to this list, an alternative driveway access point is not feasible.

The grading will occur primarily for the construction of the driveway building pad and retaining walls. All development must adhere to TRPA land capability designations or Individual Parcel Evaluation System (IPES). The more significant grading takes place within the Right of Way, this area of grading is regulated by Nevada Department of Transportation (NDOT); Washoe County would not have regulatory jurisdiction over these areas.



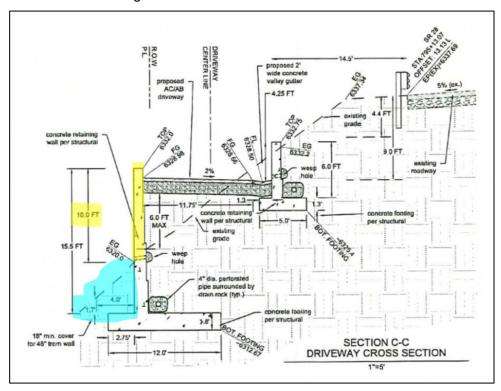




Side View of Proposed Home and Lakeshore Blvd

Standards Proposed to be Varied

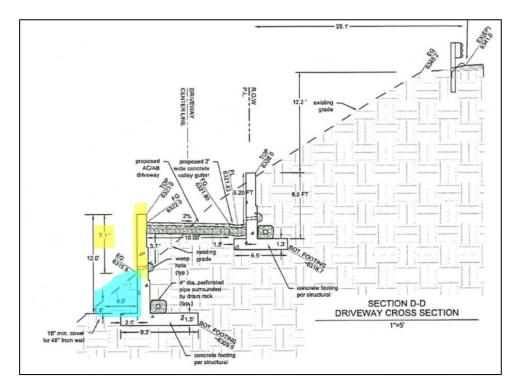
The applicant is requesting to vary standards within Washoe County Code Section 438, Major Grading. WCC Section 110.438.45 (d), Within the front yard setback area of a parcel with a residential use or zoned for residential use, retaining walls are limited to a maximum of four and one-half (4.5) feet. The applicant states that in order to successfully achieve access to the proposed residence while maintaining the maximum driveway slope permitted over the steep topography it requires a retaining wall to be greater than 4.5 feet within the front yard setback. The retaining wall found in Cross Section C-C shows a retaining wall at 10 feet, which is 4 feet over the maximum allowed height.



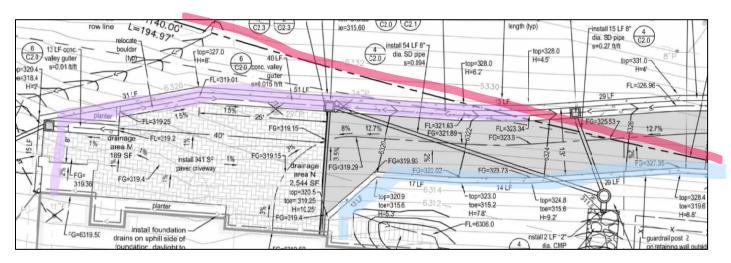
<u>Cross Section C-C (Yellow = Retaining Wall / Blue = Manufactured Slope)</u>

Additionally, the retaining wall found in Cross Section D-D shows a retaining wall at 7 feet, which is 2.5 feet over the maximum allowed height. These 2 retaining walls are required for structural support of the proposed driveway.

The large retaining walls found in Cross-Section A-A and Cross-Section B-B are found within the NDOT Right-of-Way, therefore Washoe County does not have regulatory jurisdiction over these proposed walls.



Cross Section D-D (Yellow = Retaining Wall / Blue = Manufactured Slope)



<u>Proposed Driveway (Purple = West Wall; Blue = East Wall; Red = Property Line)</u>

Along the eastern wall (blue) the proposed heights of the retaining wall are 8 feet 8 inches; 9 feet 2 inches; 7 feet 8 inches; 5 feet 3 inches, and 10 feet 2 inches. This eastern wall is important for supporting the proposed driveway. Along the western wall (purple) the proposed heights of the retaining walls are 10 feet, 8 feet, and 2 feet.

The applicant is also requesting to vary WCC Section 110.438.45 (a), *Grading shall not result in slopes in excess of, or steeper than, three horizontal to one vertical (3:1).* Cross Sections A-A, B-B, C-C, and D-D all show manufactured slopes greater than 3:1 (2:1 Max) at the base of the proposed retaining walls. These slopes cover the bottom of the retaining walls and are meant to blend with the natural grade of the site. Due to the topography of the site, staff is in support of the two requested modifications. Without these modifications the site would be undevelopable.

Incline Village/Crystal Bay Citizen Advisory Board (IV/CB CAB)

The proposed project was presented by the applicant's representative at the Citizen Advisory Board meeting on November 2, 2020. Comments by the Citizen Advisory Board members included indemnification for the County if fire engines were damage, retaining wall height, and building wall height. The CAB recommended approval with a decision of 4-1.

Reviewing Agencies

The following agencies received a copy of the project application for review and evaluation.

- Federal
 - National Resources Conservation Service
 - US Fish and Wildlife
- State of Nevada
 - Division of Environmental Protection
 - Department of Transportation
 - Division of Forestry Endangered Species
 - Department of Wildlife
- Washoe County Community Services Department
 - Planning and Building Division
 - Planning and Building Division Parks and Open Spaces
 - Planning and Building Division Water Resources
 - Engineering and Capital Projects Land Development
 - Engineering and Capital Projects Traffic
- Washoe County Health District
 - Division of Air Quality
 - Environmental Health
 - Emergency Medical Services Division
 - o Vector Disease Program
- Regional Transportation Commission
- Washoe-Storey Conservation District
- Tahoe Specific
 - Charter Communications
 - Incline Village General Improvement District
 - Nevada State Lands
 - Nevada Tahoe Conservation District
 - North Lake Tahoe Fire Protection District
 - Tahoe Regional Planning Agency
 - o Tahoe Transportation District
 - US Forest Service Lake Tahoe Basin Management Unit

Six out of the twenty-five above listed agencies/departments provided comments and/or recommended conditions of approval in response to their evaluation of the project application. A **summary** of each agency's comments and/or recommended conditions of approval and their contact information is provided. The Conditions of Approval document is attached to this staff report and will be included with the Action Order

 Washoe County Planning and Building Division imposed operational conditions that will be in effect for the life of the project.

Contact: Chris Bronczyk; 775.328.3612; cbronczyk@washoecounty.us

Washoe County Engineering addressed grading standards and conditions.

Contact: Leo Vesely, 775.328.2041, Ivesely@washoecounty.us

Washoe Storey Conservation District addressed revegetation, and tree removal items.

Contact: Jim Shaffer, 775.857.8500 ext. 131

Washoe County Health District addressed community sewer and water requirements.

Contact: James English - jenglish@washoecounty.us

 North Lake Tahoe Fire Protection District addressed emergency access and a conforming water supply.

Contact: Jennifer Donohue, 775.831.0351; jdonohue@nltfpd.net

Nevada Department of Transportation addressed access onto Lakeshore Blvd.

Contact: Alex Wolfson, 775.834.8365; awolfson@dot.nv.gov

Staff Comment on Required Findings

WCC Section 110.810.30, Article 810, *Special Use Permits*, requires that all of the following findings be made to the satisfaction of the Washoe County Board of Adjustment before granting approval of the request. Staff has completed an analysis of the special use permit application and has determined that the proposal is in compliance with the required findings as follows.

- 1. <u>Consistency.</u> That the proposed use is consistent with the action programs, policies, standards and maps of the Master Plan and the Tahoe Area Plan.
 - <u>Staff Comment:</u> The proposed grading and driveway, is consistent with the action programs, policies, standards, and maps of the Master Plan and Tahoe Area Plan.
- 2. <u>Improvements.</u> That adequate utilities, roadway improvements, sanitation, water supply, drainage, and other necessary facilities have been provided, the proposed improvements are properly related to existing and proposed roadways, and an adequate public facilities determination has been made in accordance with Division Seven.
 - <u>Staff Comment:</u> Adequate roadways, sanitation, water supply, drainage, and other necessary facilities and utilities will be provided to the site, as the grading is intended to create appropriate access and facilitate construction of a single-family residence.
- 3. <u>Site Suitability.</u> That the site is physically suitable for single family residential and for the intensity of such a development.
 - <u>Staff Comment:</u> The site is physically consistent with the Crystal Bay area of the Tahoe Basin. Slopes are steep, but if the requests are approved, the site would be suitable for grading and a single-family residence.
- 4. <u>Issuance Not Detrimental.</u> That issuance of the permit will not be significantly detrimental to the public health, safety or welfare; injurious to the property or improvements of adjacent properties; or detrimental to the character of the surrounding area.

<u>Staff Comment</u>: The issuance of this special use permit will not be significantly detrimental to the public health, safety or welfare, injurious to the property or improvement of the adjacent properties, or detrimental to the character of the surrounding area as this application complies with Article 438.

5. <u>Effect on a Military Installation.</u> Issuance of the permit will not have a detrimental effect on the location, purpose or mission of the military installation.

<u>Staff Comment:</u> Issuance of this permit will not have a detrimental effect on the location, purpose, or mission of a military installation.

Recommendation

After a thorough analysis and review, Special Use Permit Case Number WSUP20-0020 is being recommended for approval with conditions. Staff offers the following motion for the Board's consideration.

Motion

I move that, after giving reasoned consideration to the information contained in the staff report and information received during the public hearing, the Washoe County Board of Adjustment approve with conditions Special Use Permit Case Number WSUP20-0020 for Aqua Verde Investment Group, LLC, having made all five findings in accordance with Washoe County Code Section 110.810.30:

- 1. <u>Consistency.</u> That the proposed use is consistent with the action programs, policies, standards and maps of the Master Plan and the Tahoe Area Plan;
- 2. <u>Improvements.</u> That adequate utilities, roadway improvements, sanitation, water supply, drainage, and other necessary facilities have been provided, the proposed improvements are properly related to existing and proposed roadways, and an adequate public facilities determination has been made in accordance with Division Seven;
- 3. <u>Site Suitability.</u> That the site is physically suitable for single family residential and for the intensity of such a development.
- 4. <u>Issuance Not Detrimental.</u> That issuance of the permit will not be significantly detrimental to the public health, safety or welfare; injurious to the property or improvements of adjacent properties; or detrimental to the character of the surrounding area;
- 5. <u>Effect on a Military Installation.</u> Issuance of the permit will not have a detrimental effect on the location, purpose or mission of the military installation.

Appeal Process

Board of Adjustment action will be effective 10 calendar days after the written decision is filed with the Secretary to the Board of Adjustment and mailed to the applicant, unless the action is appealed to the Washoe County Board of County Commissioners, in which case the outcome of the appeal shall be determined by the Washoe County Board of County Commissioners. Any appeal must be filed in writing with the Planning and Building Division within 10 calendar days from the date the written decision is filed with the Secretary to the Board of Adjustment and mailed to the applicant.

Applicant/Owner: Aqua Verde Investment Group, LLC

6490 S. McCarran Blvd. Suite F-46

Reno, NV 89509 Attn: Gary Hill Representatives: Midkiff & Associates, Inc.

P.O. Box 12427

Zephyr Cove, NV 89448

Attn: Gary Midkiff

Designer: Susie Ynagi, Architect

P.O. Box 1662

Carnelian Bay, CA 96140



Conditions of Approval

Special Use Permit Case Number WSUP20-0020

The project approved under Special Use Permit Case Number WSUP20-0020 shall be carried out in accordance with the conditions of approval granted by the Board of Adjustment on December 3, 2020. Conditions of approval are requirements placed on a permit or development by each reviewing agency. These conditions of approval may require submittal of documents, applications, fees, inspections, amendments to plans, and more. These conditions do not relieve the applicant of the obligation to obtain any other approvals and licenses from relevant authorities required under any other act.

<u>Unless otherwise specified</u>, all conditions related to the approval of this special use permit shall be met or financial assurance must be provided to satisfy the conditions of approval prior to issuance of a grading or building permit. The agency responsible for determining compliance with a specific condition shall determine whether the condition must be fully completed or whether the applicant shall be offered the option of providing financial assurance. All agreements, easements, or other documentation required by these conditions shall have a copy filed with the County Engineer and the Planning and Building Division.

Compliance with the conditions of approval related to this special use permit is the responsibility of the applicant, his/her successor in interest, and all owners, assignees, and occupants of the property and their successors in interest. Failure to comply with any of the conditions imposed in the approval of the special use permit may result in the institution of revocation procedures.

Washoe County reserves the right to review and revise the conditions of approval related to this Special Use Permit should it be determined that a subsequent license or permit issued by Washoe County violates the intent of this approval.

For the purpose of conditions imposed by Washoe County, "may" is permissive and "shall" or "must" is mandatory.

Conditions of approval are usually complied with at different stages of the proposed project. Those stages are typically:

- Prior to permit issuance (i.e., grading permits, building permits, etc.).
- Prior to obtaining a final inspection and/or a certificate of occupancy.
- Prior to the issuance of a business license or other permits/licenses.
- Some "conditions of approval" are referred to as "operational conditions." These conditions must be continually complied with for the life of the project or business.

FOLLOWING ARE CONDITIONS OF APPROVAL REQUIRED BY THE REVIEWING AGENCIES. EACH CONDITION MUST BE MET TO THE SATISFACTION OF THE ISSUING AGENCY.

Washoe County Planning and Building Division

1. The following conditions are requirements of Planning and Building, which shall be responsible for determining compliance with these conditions.

Contact: Chris Bronczyk; Planner, 775.328.3612, cbronczyk@washoecounty.us

- a. The applicant shall attach a copy of the action order approving this project to all permits and applications (including building permits) applied for as part of this special use permit.
- b. The applicant shall demonstrate substantial conformance to the plans approved as part of this special use permit. The Planning and Building Division shall determine compliance with this condition.
- c. The applicant shall submit construction plans, with all information necessary for comprehensive review by Washoe County, and initial building permits shall be issued within two years from the date of approval by Washoe County. The applicant shall complete construction within the time specified by the building permits. Compliance with this condition shall be determined by the Planning and Building Division.
- d. All grading shall be in accordance with Article 110.438 Grading Standards.
- e. A note shall be placed on all construction drawings and grading plans stating:

NOTE

Should any cairn or grave of a Native American be discovered during site development, work shall temporarily be halted at the specific site and the Sheriff's Office as well as the State Historic Preservation Office of the Department of Conservation and Natural Resources shall be immediately notified per NRS 383.170.

f. Failure to comply with the conditions of approval shall render this approval out of compliance with this special use permit and subject to revocation. Compliance with this condition shall be determined by Planning and Building.

Washoe County Engineering and Capital Projects

2. The following conditions are requirements of the Engineering Division, which shall be responsible for determining compliance with these conditions.

Contact: Contact Name: Leo Vesely, P.E., 775.328.2313, Ivesely@washoecounty.us

- a. A complete set of construction improvement drawings, including an on-site grading plan/slope stabilization plan, shall be submitted when applying for a building/grading permit. Grading shall comply with best management practices (BMPs) and shall include detailed plans for grading, site drainage, erosion control (including BMP locations and installation details), slope stabilization, and mosquito abatement. Placement or removal of any excavated materials shall be indicated on the grading plan. Silts shall be controlled on-site and not allowed onto adjacent property.
- b. If the disturbed area exceeds 1 acre, then the following items are required:
 - I. The applicant shall obtain from the Nevada Division of Environmental Protection a Stormwater Discharge Permit and submit a copy to the Engineering Division prior to issuance of a grading or building permit.
 - II. The applicant shall complete and submit the Construction Permit Submittal Checklist and pay the Construction Stormwater Inspection Fee prior to obtaining a grading permit.
 - III. A grading bond of \$2,000/acre of disturbed area shall be provided to the Engineering Division prior to any grading revegetation bond shall be provided to the Engineering Division prior to approval of the grading or building permit.

- c. All grading and cut slopes and fill slopes shall be in accordance with Washoe County Code Article 438 Grading Standards.
- d. All retaining walls shall be designed by a licensed engineer and shall be permitted through the Building Department.
- e. All slopes shall be revegetated or mechanically stabilized. Seed mix shall be designed by a licensed landscape architect and mechanical stabilization, if any, shall be designed by a licensed civil or geotechnical engineer.

Washoe County Health District

3. The following conditions are requirements of the Health District, which shall be responsible for determining compliance with these conditions. The District Board of Health has jurisdiction over all public health matters in the Health District. Any conditions set by the Health District must be appealed to the District Board of Health.

Contact: James English, 775.328.2610, jenglish@washoecounty.us

- a. This project will connect to community water and sewer.
- b. The WCHD does not have any requirements or objections for this project as proposed.

North Lake Tahoe Fire Protection District

4. The following conditions are requirements of the North Lake Tahoe Fire Protection District, which shall be responsible for determining compliance with these conditions.

Contact: Jennifer Donohue, 775.831.0351, jdonohue@nltfpd.net

- a. Requesting access and turn around suitable to emergency vehicles.
- b. A conforming water supply; or
- c. Alternative materials, design and methods of construction and equipment in accordance with 2018 International Fire Code, Section 104.9.

Nevada Department of Transportation

5. The following conditions are requirements of the Nevada Department of Transportation, which shall be responsible for determining compliance with these conditions.

Contact: Alex Wolfson; 775.834.8365; awolfson@dot.nv.gov

- a. The project is directly adjacent and proposes access to Lakeshore Boulevard. Lakeshore Blvd is an NDOT owned and maintained road that is officially designated as State Route 28 (SR-28), and functionally classified as an urban minor arterial.
- b. NDOT requires the use of only legal permitted accesses on its State roadways. All driveway accesses and other improvements to the state highway system will be required to comply with the NDOT Access Management System and Standards, and Terms and Conditions Relating to Occupancy Permits current at the time of application. NDOT standards generally allow direct access to state routes when there are no other means of alternate access available.
- c. In addition to following local and federal guidelines, the applicant will be required to follow drainage policies and standards outlined in NDOT's Drainage Manual.
- d. The applicant will be required to obtain an NDOT occupancy permit for all improvements including driveway access proposed within the SR-28 right of way. Please contact the NDOT District II Permits Office at (775) 834-8330 for more information relating to obtaining occupancy permits.

- e. The State defers to municipal government for land use development decisions. Public involvement for community development related improvements within NDOT right of way should be considered during the municipal land use development process. Significant improvements proposed within NDOT right of way may require additional public involvement. It is the responsibility of the applicant to perform such additional public involvement.
- f. This letter does not provide for approval or disapproval of improvements proposed within NDOT right of way. Review during the NDOT occupancy permit process may result in further modification to the proposed improvements or denial.

*** End of Conditions ***



WASHOE COUNTY

COMMUNITY SERVICES DEPARTMENT Engineering and Capital Projects

1001 EAST 9TH STREET RENO, NEVADA 89512 PHONE (775) 328-3600 FAX (775) 328.3699

Date: November 1, 2020

To: Chris Bronczyk, Planner

From: Leo Vesely, P.E., Licensed Engineer

Re: Special Use Permit Case WSUP20-0020 - 447 Lakeshore Grading

APN 123-250-07

GENERAL PROJECT DISCUSSION

Washoe County Engineering staff has reviewed the above referenced application. The Special Use Permit is to allow for a driveway to traverse a slope of thirty (30) percent or greater (steeper). The Engineering Division recommends approval with the following comments and conditions of approval which supplement applicable County Code and are based upon our review of the site and the application prepared by Midkiff & Associates, Inc. The County Engineer shall determine compliance with the following conditions of approval.

For questions related to sections below, please see the contact name provided.

GENERAL CONDITIONS

Contact Information: Leo Vesely, P.E. (775) 328-2041

- 1. A complete set of construction improvement drawings, including an on-site grading plan/slope stabilization plan, shall be submitted when applying for a building/grading permit. Grading shall comply with best management practices (BMPs) and shall include detailed plans for grading, site drainage, erosion control (including BMP locations and installation details), slope stabilization, and mosquito abatement. Placement or removal of any excavated materials shall be indicated on the grading plan. Silts shall be controlled on-site and not allowed onto adjacent property.
- 2. If the disturbed area exceeds 1 acre, then the following items are required:
 - a. The applicant shall obtain from the Nevada Division of Environmental Protection a Stormwater Discharge Permit and submit a copy to the Engineering Division prior to issuance of a grading or building permit.
 - b. The applicant shall complete and submit the Construction Permit Submittal Checklist and pay the Construction Stormwater Inspection Fee prior to obtaining a grading permit.
 - c. A grading bond of \$2,000/acre of disturbed area shall be provided to the Engineering Division prior to any grading revegetation bond shall be provided to the Engineering Division prior to approval of the grading or building permit.
- 3. All grading and cut slopes and fill slopes shall be in accordance with Washoe County Code Article 438 Grading Standards.
- 4. All retaining walls shall be designed by a licensed engineer and shall be permitted through the Building Department.







Subject: WSUP20-0020 - 447 Lakeshore Grading

Date: November 1, 2020

Page: 2

5. All slopes shall be revegetated or mechanically stabilized. Seed mix shall be designed by a licensed landscape architect and mechanical stabilization, if any, shall be designed by a licensed civil or geotechnical engineer.

DRAINAGE (COUNTY CODE 110.416, 110.420, and 110.421) Contact Information: Leo Vesely, P.E. (775) 328-2041

1. No comments.

TRAFFIC AND ROADWAY (COUNTY CODE 110.436) Contact Information: Mitch Fink, (775) 328-2050

1. No comments.

From: <u>Jennifer Donohue</u>

To: <u>Bronczyk, Christopher</u>

Subject: RE: Special Use Permit Case Number WSUP20-0020 (447 Lakeshore Grading)

Date: Wednesday, October 28, 2020 2:31:06 PM

Attachments: <u>image006.png</u>

[NOTICE: This message originated outside of Washoe County -- DO NOT CLICK on links or open attachments unless you are sure the content is safe.]

Christopher,

As a condition of approval, NLTFPD requires that the applicant shall schedule a meeting with NLTFPD to identify and propose:

- 1. access and turn around suitable to emergency vehicles and
- 2. a conforming water supply; or
- 3. alternative materials, design and methods of construction and equipment in accordance with 2018 International Fire Code, Section 104.9.

Is that helpful for your recommendation?

Thank you, Jen



Jennifer Donohue Interim Fire Marshal

Office: 775.831.0351 x8127 | Cell: 775.434.4555

Email: jdonohue@nltfpd.net

866 Oriole Way | Incline Village | NV 89451









From: Bronczyk, Christopher <CBronczyk@washoecounty.us>

Sent: Wednesday, October 28, 2020 2:04 PM **To:** Jennifer Donohue < JDonohue@nltfpd.net>

Subject: RE: Special Use Permit Case Number WSUP20-0020 (447 Lakeshore Grading)

Hi Jennifer,

Can you provide conditions of approval, or denial related to these concerns?

Or additional comments related to these concerns. Without additional information it's difficult for me to provide a recommendation of denial or approval for this request.



Planner | Planning & Building Division | Community Services Department

cbronczyk@washoecounty.us | Office: 775.328.3612 | Fax: 775.328.6133 1001 E. Ninth St., Reno, NV 89512 https://www.washoecounty.us/

Let us know how we're doing. Please tell us how we did by taking a quick <u>survey</u>

From: Jennifer Donohue < <u>JDonohue@nltfpd.net</u>>

Sent: Wednesday, October 28, 2020 1:38 PM

To: Bronczyk, Christopher < CBronczyk@washoecounty.us>

Subject: Special Use Permit Case Number WSUP20-0020 (447 Lakeshore Grading)

[NOTICE: This message originated outside of Washoe County -- DO NOT CLICK on links or open attachments unless you are sure the content is safe.]

Greetings Christopher.

NLTFPD has significant operational concerns for emergency vehicle access on Case Number WSUP20-0020 and the proposed allowance "for a driveway to traverse a slope of thirty (30) percent or greater (steeper)."

Regards, Jen



Jennifer Donohue Interim Fire Marshal

Office: 775.831.0351 x8127 | Cell: 775.434.4555

Email: jdonohue@nltfpd.net

866 Oriole Way | Incline Village | NV 89451









From: <u>Jennifer Donohue</u>

To: <u>Bronczyk, Christopher</u>

Subject: Regarding NLTFPD Concerns for WSUP20-0020 (447 Lakeshore Grading)

Date: Wednesday, October 28, 2020 3:58:41 PM

[NOTICE: This message originated outside of Washoe County -- DO NOT CLICK on links or open attachments unless you are sure the content is safe.]

Greetings,

This particular section of Lakeshore Blvd. (State Route 28) is challenging for access as it is narrow and with a grade. There are three parcels (APN:123-250-07, 447 Lakeshore Blvd; APN 123-250-08, 449 Lakeshore Blvd; APN 123-250-09, 451 Lakeshore Blvd) that are currently undeveloped and therefore have non-conforming water (available for firefighting).

According to NLTFPD records, two parcels have had previously proposed projects that have yet to come to fruition. The review process of those proposed projects required the past applicants to address the non-conforming water as well as the access for emergency vehicles. As access to these parcels is challenging and buildable land is scarce, the (current) applicants may propose alternative materials, design and methods of construction and equipment in accordance with 2018 International Fire Code, Section 104.9 to satisfy (firefighting) water supply and access.

To my knowledge and after a review of records, there does not appear to be any evidence that the applicant of this project (447 Lakeshore) has engaged NLTFPD for preliminary consultation like previous projects for this area. This project (447 Lakeshore) has been reviewed by the NLTFPD Fuels Division, under a pre-TRPA review, of the vegetation in an effort to determine the construction type (IR1); however, that does not constitute an approval of the project, access, or water supply.

I hope this information is helpful and provides context and historical reference.

Regards, Jen



Jennifer Donohue Interim Fire Marshal

Office: 775.831.0351 x8127 | Cell: 775.434.4555

Email: jdonohue@nltfpd.net

866 Oriole Way | Incline Village | NV 89451











October 30, 2020

Washoe County Community Services Planning and Development Division PO Box 11130 Reno, NV 89520-0027

RE: 447 Lakeshore Grading; 123-250-16

Special Use Permit; WSUP20-0020

Dear Washoe County Staff:

The following conditions are requirements of the Washoe County Health District, Environmental Health Division, (WCHD) which shall be responsible for determining compliance with these conditions.

Contact Name - James English - jenglish@washoecounty.us

- a) Condition #1: This project will connect to community water and sewer.
- b) Condition #2: The WCHD does not have any requirements or objections for this project as proposed.

If you have any questions or would like clarification regarding the foregoing, please contact James English, EHS Supervisor at jenglish@washoecounty.us regarding all Health District comments.

Sincerely,

EHS Supervisor

James English, REH

Environmental Health Services Division

Washoe County Health District





Washoe-Storey Conservation District

Bret Tyler Chairmen Jim Shaffer Treasurer Cathy Canfield Storey app Jean Herman Washoe app

1365 Corpotate Blvd. RenoNV 89502 775 857-8500 ext. 131 nevadaconservation.com

October 22, 2020

Washoe County Community Services Department

C/O Chris Bronczyk, Planner

1001 E Ninth Street, Bldg. A

Reno, NV 89512

R: WSUP20-0020 447 Lakeshore

Dear Chris,

In reviewing the special use permit for a driveway to traverse a slope of 30 percent, the Conservation District has the following comments.

The District will require a vegetation plan to review for the 3:1 slope from a qualified professional that includes a seed mix based on the soil, contingency water plan, fertilizer plan, erosion control structures and a monitoring plan with updates provided to the Conservation District after the growing season (October 31) every year for a three year period.

To prevent the spread of noxious weeds during grading, the applicant shall collaborate with the Conservation District to develop an onsite weeds management plan to ensure weed seeds do not impact other areas utilizing certified weed free material.

With 11 native trees removed for the proposed driveway, the District requires to mitigate this loss at minimum a 1:1 planting of the same size and same tree variety in addition to the proposed landscape plan.

If the 1:1 slope is mechanically stabilized, the District will require 3/4 to 1 1/2-inch D size rock in the voids of the rip rap slope to reduce undermining by small animals.

We recommend as a condition the exterior of the building paint color palette be earth tone colors including the roofing material.

Thank you for providing us the opportunity to review the project that may have impacts on our natural resources.

Sincerely,

Tyler-Shaffer



STATE OF NEVADA DEPARTMENT OF TRANSPORTATION

1263 S. Stewart Street Carson City, Nevada 89712

KRISTINA L. SWALLOW, P.E., Director

November 4, 2020

Washoe County Community Services Department Planning and Building Division 1001 East 9th Street Reno. NV 89512 Attention: Chris Bronczyk, Planner

SENT VIA ELECTRONIC MAIL

RE: WSUP20-0020 – 447 Lakeshore Grading

Dear Mr. Bronczyk,

Nevada Department of Transportation (NDOT) staff has reviewed the following application and provided comments accordingly:

Special Use Permit Case Number WSUP20-0020 (447 Lakeshore Grading) – For possible action, hearing, and discussion to approve a Special Use Permit to allow for a driveway to traverse a slope of thirty (30) percent or greater (steeper).

NDOT comments:

- 1. The project is directly adjacent and proposes access to Lakeshore Boulevard. Lakeshore Blvd is an NDOT owned and maintained road that is officially designated as State Route 28 (SR-28), and functionally classified as an urban minor arterial.
- 2. NDOT requires the use of only legal permitted accesses on its State roadways. All driveway accesses and other improvements to the state highway system will be required to comply with the NDOT Access Management System and Standards, and Terms and Conditions Relating to Occupancy Permits current at the time of application. NDOT standards generally allow direct access to state routes when there are no other means of alternate access available.
- 3. In addition to following local and federal guidelines, the applicant will be required to follow drainage policies and standards outlined in NDOT's Drainage Manual.
- 4. The applicant will be required to obtain an NDOT occupancy permit for all improvements including driveway access proposed within the SR-28 right of way. Please contact the NDOT District II Permits Office at (775) 834-8330 for more information relating to obtaining occupancy permits.
- 5. The State defers to municipal government for land use development decisions. Public involvement for community development related improvements within NDOT right of way should be considered during the municipal land use development process. Significant

improvements proposed within NDOT right of way may require additional public involvement. It is the responsibility of the applicant to perform such additional public involvement.

6. This letter does not provide for approval or disapproval of improvements proposed within NDOT right of way. Review during the NDOT occupancy permit process may result in further modification to the proposed improvements or denial.

Thank you for the opportunity to review this application. NDOT reserves the right to incorporate further changes and/or comments as these applications and design reviews progress. Should you have any questions, please contact Alex Wolfson at (775) 834-8365.

Sincerely,

—DocuSigned by:

F9FB080A68BF478...
Tara Smaltz, PE

Engineering Services Manager

NDOT District II

—DocuSigned by:
Olex Wolfson

8D80C88AB3244A2...

Alex Wolfson, PE

Traffic Engineer

NDOT District II

Cc: Jessen Mortensen, PE – NDOT Structures Mike Fuess, PE, PTOE – NDOT District Engineer

File



November 5, 2020

Chris Bronczyk, Planner
Washoe County Community Services Department
Planning & Building Division
1001 E. Ninth St., Reno, NV 89512

Subject: Incline Village CAB Meeting Questions/Answers

Special Use Permit Request WSUP20-0020

447 State Route 28, Crystal Bay APN# 123-250-07

Aqua Verde Investment Group, LLC

Dear Chris,

Please find below the IV CAB members questions in bold and the applicant's representative responses in italics.

1. Has NDOT (commented/reviewed project) chimed in to see how close this is?

Yes, NDOT is currently reviewing the project and has issued a conditional approval. NDOT has to approve the driveway approach before construction can commence.

2. Indemnification for the County, if fire engine were damaged?

This would be up to the County's attorneys. The driveway approach is wide enough to accommodate a fire engine. Also, the fire engine could be staged along the NDOT shoulder near the NDOT storm drain on the south side of the property. If necessary, a fire hydrant could be provided.

- 3. Staff Discussion re: NDOT will provide staff approval requirements on Friday.
- 4. Staff Discussion re: 4.5-ft retaining wall height code reason to prevent property owners from constructing high walls in the front yard setback and blocking views from adjacent neighbors. This project is a different situation because the retaining walls are down slope of SR28 and not visible from the public.
- 5. What is the highway width, as bike lanes are likely the only sort of non-motorized access that is possible? The question was mentioned in the context of the idea that it

447 State Route 28 Aqua Verde Investment Group, LLC IV CAB Meeting 11/5/2020 Page 2 of 2

may be possible to narrow the lanes to 10' to reduce speeds and make room for a bike lane.

State Route 28 right-of-way width fronting the project site is 140-ft wide. The highway width measures approximately 26-ft from the edge of pavement to edge of pavement.

6. Were other design options looked at, with a shorter driveway?

Yes, other design options were considered, but with the site steep slope, maintaining the 12% maximum driveway slope, building placement and building height limitation all dictate how access is achieved to the residence.

7. CAB Member raised the concern of the length and width of the cut for the driveway and nearby SR28. Concern about disturbance of the slope and SR 28 falling out.

It was pointed out that the actual depth of cut is minimal on the highway side of the driveway and on the downhill side of the driveway the cut is only as necessary to construct the retaining wall. Also, NDOT is reviewing the plans and has required that there be a single retaining wall and NOT a tiered retaining system.

8. Staff reminded the CAB members that the SUP is grading on slopes 30% or greater, not that the driveway slope would be only 12%, not 30%.

9. Staff reminded the CAB members that the only portion for review is from the property line to the building entry, the area off the parcel is NDOT right-of-way and not Washoe County's jurisdiction.

10. CAB Member raised the concern of building height.

TRPA has reviewed the building height to comply with its Code and has issued a conditional permit for the project.

Please feel free to contact us if you have any questions.

Sincerely,

Melissa Bickenbach

Wolissa Bickenbach

Associate Planner



October 29, 2020

Washoe County Community Services Department Planning & Building Division Chris Bronczyk, Planner 1001 E. 9th Street Reno, NV 89512

Subject: Amended Special Use Permit for a Proposed Single-Family Dwelling and Driveway

447 Lakeshore Blvd., Crystal Bay, NV APN# 123-250-07

WBLD20-101375

Dear Chris,

Please accept the below description and rationale to supplement the Special Use Permit application request, for the proposed private driveway and new single-family residence for the above-referenced project.

The Special Use Permit is being requested to allow three Washoe County Standards to be varied, and are primarily due to the existing conditions and constraints of the property.

1. Article 438.35 (a)(3)

(a) Major Grading Permits (Grading Requiring a Special Use Permit). A special use permit, pursuant to Article 810, is required for all major grading. Major grading is any clearing, excavating, cutting, filling, grading, earthwork construction, earthen structures and storage of earth, including fills and embankments that meet or exceed any one (1) or more of the following thresholds (for the purposes of this section the County Engineer shall determine the slope of the project area): (3) Any driveway or road that traverses any slope of thirty (30) percent or greater (steeper);

The parcel is situated on a steep slope in Crystal Bay and like many properties in the basin and specifically in Crystal Bay and Incline Village, the site slopes downward from State Route 28/Lakeshore Blvd. towards Lake Tahoe in excess of 30% slope. In this case, because the parcel and home site is below the roadway and the upper portion of the parcel crosses the fill slope from construction of the roadway there is no option to avoid having the driveway crossing the area of greater than 30% slope. Without County approval to cross the area of 30% slope the parcel would not be developable.

Although, the majority of the site is predominately steep, the area along the highway is particularly steep as it is the fill that supports the highway above. There are several constraining

447 Lakeshore Blvd. Amended Special Use Permit October 29, 2020 Page **2** of **3**

factors that dictated the building placement and the reason why the driveway must traverse the steep slope.

- The building was positioned within the TRPA established building site
- The building was positioned outside the designated Backshore Boundary
- The building was positioned on the natural bench that is somewhat flatter
- Maintaining the maximum allowed driveway slope to the building site from State Route
 28 highway grade
- TRPA building height regulations the maximum building height elevation sets the driveway elevation.
- TRPA scenic regulations from Lake Tahoe and State Route 28 lowering the garage roof height to not be visible from State Route 28. Utilized existing trees on the lakeside for scenic mitigation screening.
- The building was positioned to limit excessive tree removal and to retain the largest mature trees
- The required Building Setbacks
- The existing NDOT easement for a highway storm drain and outlet structure

Because all of these factors established the building placement, it is necessary that the driveway traverse the steep slope. Therefore, an alternative driveway access point is not feasible.

2. Article 438.45 (a) Grading shall not result in slopes in excess of, or steeper than, three horizontal to one vertical (3:1).

The second reason the Special Use Permit is being requested is that the steep topography results in 3:1 manufactured slopes. In order to access the building access and residence, the retaining wall that supports the driveway results in a manufactured slope of 3:1. The 3:1 manufactured slope covers the bottom of the driveway retaining wall, which is the backfill against the retaining wall to blend with the natural grade of the site.

3. Article 438.45 (d) Within the front yard setback area of any parcel with a residential use or zoned for residential use, retaining walls are limited to a maximum height of four and one-half (4.5) feet.

In order to achieve access to the building site for the proposed residence while maintaining the maximum driveway slope over the steep topography creates a condition where the retaining wall is over 4.5-ft in height in the front setback. In the Driveway Cross Section C-C, the portion of the retaining wall that supports the driveway is 6-ft, which is 1.5-ft over the maximum standard height. The Driveway Cross Section D-D is 3.7-ft and therefore is not over height. Driveway Cross Sections A-A and B-B are within the NDOT Right-of-Way and are not subject to Washoe County Special Use Permit purview.

447 Lakeshore Blvd. Amended Special Use Permit October 29, 2020 Page **3** of **3**

Due to the site conditions and the multiple constraining factors, creates a circumstance where a deviation from the Washoe County Standards is necessary and critical in the fruition of the development of this project; otherwise the property would be undevelopable.

Please feel free to contact us if you require additional information for the Special Use Permit request.

Sincerely,

Melissa Bickenbach Associate Planner

Melissa Brikenbard

Washoe County Development Application

Your entire application is a public record. If you have a concern about releasing personal information, please contact Planning and Building staff at 775.328.6100.

Project Information	S	Staff Assigned Case No.:		
Project Name: Aqua Verde Investment Grou	p, LLC			
Description requested to allow the fo	llowing Washoe County sta	oposed single-family dwelling, a Special Use andards to be varied: 1) grading on slopes g yard setback and 3) manufactured slopes g	reater than 30% slope, 2)	
Project Address: 447 State Rou	ute 28			
Project Area (acres or square fee	et): 51,839 sq. ft.			
Project Location (with point of re	ference to major cross	streets AND area locator):		
The property is located between Go and Crystal Tower.	onowabie Rd.			
Assessor's Parcel No.(s):	Parcel Acreage:	Assessor's Parcel No.(s):	Parcel Acreage:	
123-250-07	51,839 sq. ft.			
Indicate any previous Washo	e County approval	s associated with this applica	tion:	
Case No.(s).				
Applicant Information (attach additional sheets if necessary)				
Property Owner:		Professional Consultant:		
Name: Aqua Verde Investmer	nt Group, LLC	Name: Midkiff & Associates, I	nc.	
Address: 6490 S. McCarran Blvd. Suite F-46		Address: P.O. Box 12427		
Reno, NV	Zip: 89509	Zephyr Cove, NV	Zip: 89448	
Phone:	Fax:	Phone: 775-588-1090	Fax: 588-1091	
Email: garythesurf@gmail.com		Email: Gary@midkiffandassoc.com		
Cell:	Other:	Cell:	Other:	
Contact Person: Gary Hill		Contact Person: Gary Midkiff		
Applicant/Developer:		Other Persons to be Contacted:		
Name: Same as Property Owr	ner	Name: Susie Ynagi, Architect		
Address:		Address: P.O.Box 1662		
	Zip:	Carnelian Bay, CA	Zip: 96140	
Phone:	Fax:	Phone: 530-583-1789	Fax:	
Email:		Email: susiey@jps.net		
Cell:	Other:	Cell: 530-546-1789	Other:	
Contact Person:		Contact Person: Susie Ynagi		
	For Office	Use Only		
Date Received:	Initial:	Planning Area:		
County Commission District:		Master Plan Designation(s):		
CAB(s):		Regulatory Zoning(s):		

Special Use Permit Application Supplemental Information

(All required information may be separately attached)

1.	What is the project b	eing requested?		
			•	

The special use permit is being requested as the proposed private driveway traverses slopes greater than 30% slope.

2. Provide a site plan with all existing and proposed structures (e.g. new structures, roadway improvements, utilities, sanitation, water supply, drainage, parking, signs, etc.)

See attached civil site plans.

3. What is the intended phasing schedule for the construction and completion of the project?

The schedule is to commence construction of the single-family dwelling and driveway is Spring 2021 and will take three years to complete. Please refer to the attached construction methodology and sequencing prepared by Remick & Associates.

4. What physical characteristics of your location and/or premises are especially suited to deal with the impacts and the intensity of your proposed use?

The proposed use of the property is a single-family dwelling, which the grading/disturbance is necessary in order to construct the driveway and residence. The proposed use is consistent with the Master Plan classification as Suburban Residential and zoned Medium Density Suburban. The property is surrounded by existing and new single-family homes along Lakeshore and Crystal Bay, consistent with the proposed project. The property has a high IPES score of 834 with an allowable land coverage of 29%, which is considered adequate for development.

5. What are the anticipated beneficial aspects or affects your project will have on adjacent properties and the community?

The development of the property will result in increase of property values to adjacent properties.

6. What are the anticipated negative impacts or affect your project will have on adjacent properties? How will you mitigate these impacts?

Single-family dwelling is considered a relatively low impact to adjacent properties. The residence will be built below the highway grade and downslope, to avoid blocking views from the roadway. Furthermore, the residence and driveway will be heavy screened with vegetation to further mitigate scenic impacts from the roadway and from Lake Tahoe.

7. Provide specific information on landscaping, parking, type of signs and lighting, and all other code requirements pertinent to the type of use being purposed. Show and indicate these requirements on submitted drawings with the application.

The proposed residence includes a garage that can accommodate four-six vehicles, plus the driveway can accommodate additional vehicle parking, as necessary. The landscaping plan consists of native trees and plants within the Tahoe Basin and provides screening of the residence in order to comply with the TRPA scenic regulations. The exterior light fixtures will be shielded and directed downward to not shed light onto adjacent properties and consistent with the TRPA lighting standards.

	Yes			■ No		
Utilitie	ec.					
a. Sewer Service b. Electrical Service		IVGID				
		NV Energy				
	elephone Service		ATT & Spect	um		
	PG or Natural Gas		SW Gas		··	
	Solid Waste Disposa			Waste Management		
f. C	Cable Television Ser	vice	ATT & Spectum			
a. V	Vater Service		IVGID			
			1			
For r Requ	most uses, Washo	the dedica	Code, Chapt	er 110, Article 422, Waterights to Washoe County. could dedication be required acre-feet per year	Please indicate the	
For r Requ and c	most uses, Washo lirements, requires t quantity of water righ	the dedica	Code, Chapt	rights to Washoe County. ould dedication be required	Please indicate the	
For r Requand c h. F	most uses, Washo lirements, requires t quantity of water righ	the dedica	Code, Chapt	rights to Washoe County. could dedication be required acre-feet per year	Please indicate the	

10. Community Services (provided and nearest facility):

a. Fire Station	NLTFPD - North Lake Tahoe Fire Station 2
b. Health Care Facility	Incline Village Community Hospital
c. Elementary School	Incline Elementary
d. Middle School	Incline Middle School
e. High School	Incline High
f. Parks	Preston Field
g. Library	Incline Village Library
h. Citifare Bus Stop	Crystal Bay - SR28 & Amagosa Rd.

8

Special Use Permit Application for Grading

Supplemental Information
(All required information may be separately attached)

1.	What is the purpose of the grading?
	The purpose of the grading is to construct a private driveway and a proposed single-family residence.
2.	How many cubic yards of material are you proposing to excavate on site?
	The estimated earthwork quantities for the driveway only is: 150 CY of Cut & 316 CY of Fill
3.	How many square feet of surface of the property are you disturbing?
	The approximate grading disturbance on the subject property is 19,713 sq. ft.
4.	How many cubic yards of material are you exporting or importing? If none, how are you managing to balance the work on-site?
	Approximately 316 CY of material will be imported. Material will be off-hauled to a TRPA approved location, (such as FW Carson) for storage and holding and then brought back to the site for use as fill, when appropriate.
5.	Is it possible to develop your property without surpassing the grading thresholds requiring a Special Use Permit? (Explain fully your answer.)
	In order to adhere to the strict Lake Tahoe basin development standards, it would not be possible to develop the property without grading on slopes greater than 30%. Similar to other properties in Crystal Bay, the entire property is 30% slope or more in order to limit visibility from the roadway, the building was sited lower on-site. In order to comply with building height standards and driveway slope, the driveway entry was shifted to the north. The steep slope conditions of Crystal Bay and the numerous limiting development standards, creates a situation where grading standards are exceeded.
6.	Has any portion of the grading shown on the plan been done previously? (If yes, explain the circumstances, the year the work was done, and who completed the work.)
	No work has been done.
7.	Have you shown all areas on your site plan that are proposed to be disturbed by grading? (If no, explain your answer.)
	The proposed disturbance is identified on the site plan as "area of grading".

8. Can the disturbed area be seen from off-site? If yes, from which directions and which properties or roadways?

During construction the disturbed areas of driveway and building pad will be visible from off-site, from Lakeshore Blvd., properties above the subject property and Lake Tahoe. After construction is completed and vegetation is well established, the driveway will be screened from off-site views, as well as the residence to comply with the TRPA scenic regulations.

9. Could neighboring properties also be served by the proposed access/grading requested (i.e. if you are creating a driveway, would it be used for access to additional neighboring properties)?

The proposed driveway is being created to serve one single-family residence. Given the topography of the site, a shared driveway would not be feasible and would create more disturbance.

10. What is the slope (horizontal/vertical) of the cut and fill areas proposed to be? What methods will be used to prevent erosion until the revegetation is established?

The slope is greater than 30% of the cut and fill areas of the driveway. Temporary BMPs will remain in place until the new plantings have established, as shown on the civil plans and described in the construction methodology.

11. Are you planning any berms?

L.	h. v	
IV es	INO X	If yes, how tall is the berm at its highest?
11 00	110 /	if yes, now tall is the bern at its highest:

12. If your property slopes and you are leveling a pad for a building, are retaining walls going to be required? If so, how high will the walls be and what is their construction (i.e. rockery, concrete, timber, manufactured block)?

Yes, retaining walls will be required to support the driveway and the three foundation walls for the residence.

13. What are you proposing for visual mitigation of the work?

The residence will be built below the highway grade and downslope, to avoid blocking the view from the roadway. Furthermore, the residence and driveway will be screened with vegetation to further mitigate scenic impacts.

14. Will the grading proposed require removal of any trees? If so, what species, how many and of what size?

The proposed driveway and residence will require 11 trees to be removed. 1-8"P, 2-12" P, 25" Snag, 34" P, 27" P, 2-11" F, 10" F, 17" F, 7" P

15. What type of revegetation seed mix are you planning to use and how many pounds per acre do you intend to broadcast? Will you use mulch and, if so, what type?

Please refer to the landscape plan sheets LS-1.1, LI-3.1, which details the revegetation plan.

16.	How are you providing temporary irrigation to the disturbed area?							
	Please refer to landscape plan sheets LI3.1 and LI3.2.							
17.	Have you reviewed the revegetation plan with the Washoe Storey Conservation District? If yes, have you incorporated their suggestions?							
	No, the plan has not been reviewed by the conservation district.							
18.	Are there any restrictive covenants, recorded conditions, or deed restrictions (CC&Rs) that may prohibit the requested grading?							
	Yes No X If yes please attach a copy							

Property Owner Affidavit

Applicant Name: Aqua Verde Investment Group, LLC

The receipt of this application at the time of submittal does not guarantee the application complies with all requirements of the Washoe County Development Code, the Washoe County Master Plan or the applicable area plan, the applicable regulatory zoning, or that the application is deemed complete and will be processed.
STATE OF NEVADA)
COUNTY OF WASHOE)
I, Gary James Hill Manager (please print name)
being duly sworn, depose and say that I am the owner* of the property or properties involved in this application as listed below and that the foregoing statements and answers herein contained and the information herewith submitted are in all respects complete, true, and correct to the best of my knowledge and belief. I understand that no assurance or guarantee can be given by members of Planning and Building. (A separate Affidavit must be provided by each property owner named in the title report.)
Assessor Parcel Number(s): 123-250-07
Printed Name Aqua Venos (NVE rm 1961 GPan p LLC
Signed 6980 5. Mcaren 8400 \$ 2-46
Rend NO 89509
Subscribed and sworn to before me this
PAMELA A JIMENEZ Notary Public in and for said county and state PAMELA A JIMENEZ Notary Public-State of Nevada APPT NO 00 00000000000000000000000000000000
My commission expires: 8/03/2023 APPT. NO. 03-84177-5 My Appt. Expires 08-03-2023
*Owner refers to the following: (Please mark appropriate box.)
□ Owner
☐ Corporate Officer/Partner (Provide copy of record document indicating authority to sign.)
□ Power of Attorney (Provide copy of Power of Attorney.)
 Owner Agent (Provide notarized letter from property owner giving legal authority to agent.)
☑ Property Agent (Provide copy of record document indicating authority to sign.)
□ Letter from Government Agency with Stewardship

ENTITY INFORMATION

ENTITY INFORMATION

Entity Name: AQUA VERDE INVESTMENT

GROUP LLC

Entity Type: Domestic Limited-Liability Company

Formation Date: 05/10/2011

Termination Date: Perpetual

Series LLC:

Entity Number: E0268532011-2

Entity Status: Active

NV Business ID: NV20111316645

Status: Active

Annual Report Due Date: 5/31/2021

Restricted LLC:

REGISTERED AGENT INFORMATION

Name of Individual or MARK G SIMONS

Legal Entity:

CRA Agent Entity

Type:

Registered Agent Type: Commercial Registered Agent

NV Business ID:

Office or Position:

Jurisdiction:

Street Address: 6490 S. MCCARRAN BLVD., STE.

F-46, RENO, NV, 89509, USA

Mailing Address:

Individual with JODI ALHASAN

Authority to Act:

Fictitious Website or **Domain Name:**

□ VIEW HISTORICAL DATA

Title

Manager

Name

OFFICER INFORMATION

NAPLES INVESTMENTS FAMILY LIMITED PARTNERSHIP

Address

1631 E. CHEERY LYNN, PHOENIX, AZ, 85016, USA

Last Updated

05/24/2019 Active

Status

Page 1 of 1, records 1 to 1 of 1

Filing History

Name History

Mergers/Conversions

Return to Search

Return to Results



OPERATING AGREEMENT

FOR

AQUA VERDE INVESTMENT GROUP, LLC a Nevada Limited Liability Company

THIS OPERATING AGREEMENT is made effective as of the 11th day of May, 2011, by Naples Investments Family Limited Partnership, an Arizona limited partnership ("Member").

RECITALS

- A. On May 10, 2011, Articles of Organization forming Aqua Verde Invedstment Group LLC ("Company") were filed with the Nevada Secretary of State.
- B. The Member wishes to define its interests, rights, and obligations by means of this Operating Agreement.

THEREFORE, it is agreed as follows.

SECTION ONE

Organization of Limited Liability Company

- 1.1 <u>Purpose</u>. The purpose of the Company shall include all lawful activity that may be approved in advance by the Member unanimously,
- 1.2 <u>Member and Interests</u>. The Original Member of the Company is as follows:

Name and Address

Percentage Interest

Naples Investments Family Limited Partnership
1631 E. Cheery Lynn
Phoenix, Arizona 85016

1.3 <u>Capital Contributions</u>. The contributions by each Member, together with

any other real or personal property acquired by the Company, shall be referred to as the "Assets".

If the Members determine that additional capital is required for development of the assets, then all Members shall contribute their pro rata share of such additional capital within ninety (90) days of issuance of written notice to each Member of the amount of additional capital due from such Member.

- 1.4 <u>Control</u>. Each Member shall be entitled a vote equal to his or her fractional interest in the Company. The following decisions shall require unanimous written consent by the Members of the Company, (a) contribution of additional capital; (b) admission of additional Members; (c) encumbrance or sale of substantially all of the Assets; (d) dissolution of the Company prior to sale of the Assets or prior to the term of the Company's duration; (e) continuance of the Company notwithstanding sale or abandonment of the business or Assets or death of a Member; and (f) modification or amendment of this Agreement.
- 1.5 Admission of Additional Members. If additional capital is required within the Company, but one or more of the Members elects not to contribute all or any part of the additional capital, then upon a unanimous vote of the Members, additional Member(s) may be admitted and may be required to contribute in cash, services, or promissory notes as such additional capital may be needed. All additional members shall execute and be bound by the terms of this Agreement as it may be amended from time to time.

SECTION TWO

Management of Business and Distribution of Profits

2.1 Management. The Company is managed by its sole Member Naples Investments Family Limited Partnership, an Arizona limited partnership ("Naples") Naples hereby designates its General Partners Gary James Hill and Kimberly L. Hill ("Managers") to act for and on behalf of the Member Manager. Either may act for and bind the Company. The Managers shall secure all services and materials necessary for the development, operation, and management of the business, including the employment of accountants, legal counsel, managing agents or other experts to perform services for the Company and to compensate them from Company funds; shall obtain and maintain in force adequate policies of comprehensive general liability and property damage insurance, worker's compensation, and fidelity bonds with respect to the business and its operations; shall maintain all books and records and make all government filings (including tax returns); shall enter into and execute contracts and other documents on behalf of the Company; and shall secure adequate and necessary permits, labor, materials, and services to conduct the business.

Unless authorized to do so by this Operating Agreement or by the Managers of the Company, no attorney-in-fact, employee or other agent of the Company shall have any power or authority to bind the Company in any way, to pledge its credit or to render it liable pecuniarily for any purpose. The Member shall have the power and authority to bind the Company.

2.2 <u>Liability for Certain Acts</u>. The Managers shall perform their duties as

waiver of any such provision in the future. This Agreement shall be interpreted and enforced according to the laws of the State of Nevada.

- 4.3 <u>Binding Effect</u>. This Agreement shall inure to the benefit and shall be binding upon the parties, their legal representatives and assigns.
 - 4.4 Gender, Number and Tense. Except as required by the context:
 - (a) The masculine gender includes the feminine and neuter genders.
- (b) The singular number includes the plural number, and the plural includes the singular.
 - (c) The present tense includes the future tense.

IN WITNESS WHEREOF, the Member hereto has executed this Agreement on the day and year first above written.

NAPLES INVESTMENT FAMILY LIMITED PARTNERSHIP an Arizona-limited partnership

Kimberly L. Hill. General Partner

Date: 10/06/2020

Property Tax Reminder Notice

Page: 1

WASHOE COUNTY PO BOX 30039 RENO, NV 89520-3039 775-328-2510 PIN: 12325007

AIN:

Balance Good Through: 10/06/2020

Current Year Balance: \$0.00

Prior Year(s) Balance: \$0.00

(see below for details)

Total Due: \$0.00

AUTO

C/O MARK G SIMONS ESQ AQUA VERDE INVEST GRP LLC 6490 S MCCARRAN BLVD F 46 RENO NV 89509

Description:

Situs: 447 LAKESHORE BLVD

INCLINE VILLAGE

This is a courtesy notice. If you have an impound account through your lender or are not sure if you have an impound account and need more information, please contact your lender directly. Please submit payment for the remaining amount(s) according to the due dates shown. Always include your PIN number with your payment. Please visit our website: www.washoecounty.us/treas

Current Charges									
PIN Year Bill Number			Inst	Due Date	Charges	Interest	Pen/Fees	Paid	Balance
12325007	2020	2020509351	1	08/17/2020	1,262.03	0.00	50.48	1,312.51	0.00
12325007	2020		2	10/05/2020	1,261.90	0.00	0.00	1,261.90	0.00
12325007	2020		3	01/04/2021	1,261.89	0.00	0.00	1,261.89	0.00
12325007	2020		4	03/01/2021	1,261.89	0.00	0.00	1,261.89	0.00
Current Year Totals					5,047.71	0.00	50.48	5,098.19	0.00

Prior Years								
PIN Year Bill Number Charges Interest Pen/Fees F						Paid	Balance	
Prior Years Total								

Bill Detail

Back to Account Detail Change of Address Print this Page

Washoe County Parcel Informa	ation	
,		
Parcel ID	Status	Last Update
12325007	Active	10/6/2020 1:40:22 AM
Current Owner: AQUA VERDE INVEST GRP LLC 6490 S MCCARRAN BLVD F 46 RENO, NV 89509	SITUS: 447 LAKESHOR INCLINE VILLAC	
Taxing District	Geo CD:	

5200

Township 16 Section Lot A Block Range 18 SubdivisionName _UNSPECIFIED

Installments										
Period	Due Date	Tax Year	Tax	Penalty/Fee	Interest	Total Due				
INST 1	8/17/2020	2020	\$0.00	\$0.00	\$0.00	\$0.00				
INST 2	10/5/2020	2020	\$0.00	\$0.00	\$0.00	\$0.00				
INST 3	1/4/2021	2020	\$0.00	\$0.00	\$0.00	\$0.00				
INST 4	3/1/2021	2020	\$0.00	\$0.00	\$0.00	\$0.00				
		Total Due:	\$0.00	\$0.00	\$0.00	\$0.00				

Legal Description

Tax Detail			
	Gross Tax	Credit	Net Tax
<u>Incline Recreati</u>	\$830.00	\$0.00	\$830.00
<u>Incline Village</u>	\$532.27	(\$393.70)	\$138.57
North Lake Tahoe 2	\$2,630.88	(\$1,938.02)	\$692.86
State of Nevada	\$690.20	(\$477.01)	\$213.19
Washoe County	\$5,650.30	(\$3,905.06)	\$1,745.24
Washoe County Sc	\$4,622.31	(\$3,194.59)	\$1,427.72
LAKE TAHOE WATER BASIN	\$0.13	\$0.00	\$0.13
Total Tax	\$14,956.09	(\$9,908.38)	\$5,047.71

Payment History								
Tax Year	Bill Number	Receipt Number	Amount Paid	Last Paid				
2020	2020509351	B20.113259	\$5,098.19	9/30/2020				

Pay By Check

Please make checks payable to: **WASHOE COUNTY**

WASHOE COUNTY TREASURER

Mailing Address:

P.O. Box 30039 Reno, NV 89520-3039

Overnight Address:

1001 E. Ninth St., Ste D140 Reno, NV 89512-2845

Change of Address

All requests for a mailing address change must be submitted in writing, including a signature (unless using the online form).

To submit your address change online click here

Address change requests may also be faxed to: (775) 328-3642

Address change requests may also be mailed to: Washoe County Assessor 1001 E 9th Street Reno, NV 89512-2845

The Washoe County Treasurer's Office makes every effort to produce and publish the most current and accurate information possible. No warranties, expressed or implied, are provided for the data herein, its use, or its interpretation. If you have any questions, please contact us at (775) 328-2510 or tax@washoecounty.us

This site is best viewed using Google Chrome, Internet Explorer 11, Mozilla Firefox or Safari.

From: TAX

To: Melissa Bickenbach

Subject: RE: Proof of Property Tax Payment for Special Use Permit Application - 123-250-07

Date: Tuesday, October 06, 2020 10:57:07 AM

Attachments: image001.png

image002.png image003.png image004.png 123-250-07.pdf

Good morning,

Please find the attached 2020/21 revenue object statement for the parcel #123-250-07. This information can also be found on our website.

To inquire on the tax status of any parcel at any time, visit our website at www.washoecounty.us/treas and click the "View or Pay Taxes" link.

Please do not hesitate to contact our office if you have any other questions.

Thank you,



Marquette Smith

Account Clerk II | Washoe County Treasurer

Masmith@washoecounty.us | Office: 775.328-2500

PO Box 30039, Reno, NV 89520-3039
Pay online: | www.washoecountv.us/treas



<u>Disclaimer:</u> The Washoe County Treasurer's Office will retain e-mail correspondence for 30 days. It is your responsibility to retain copies for future reference.

From: Melissa Bickenbach < melissa@midkiffandassoc.com>

Sent: Tuesday, October 6, 2020 10:27 AM

To: TAX <tax@washoecounty.us>

Subject: Proof of Property Tax Payment for Special Use Permit Application

[NOTICE: This message originated outside of Washoe County -- DO NOT CLICK on links or open attachments unless you are sure the content is safe.]

Good Morning,

Could you kindly provide a written statement of the property tax payment status for this parcel?

447 Lakeshore Blvd.


APN# 123-250-07

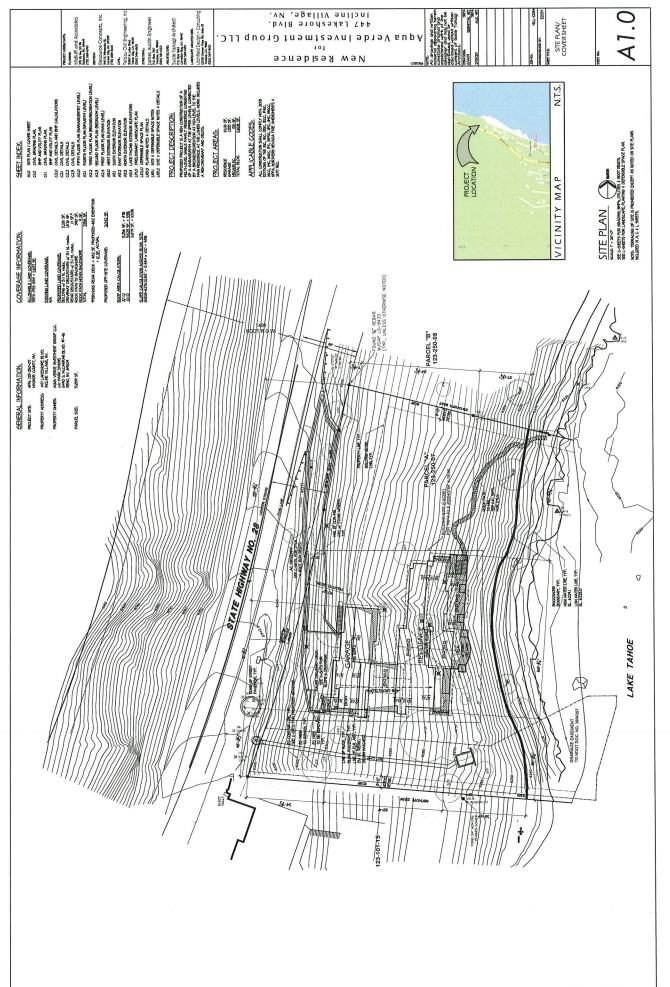
Aqua Verde Investment Group, LLC





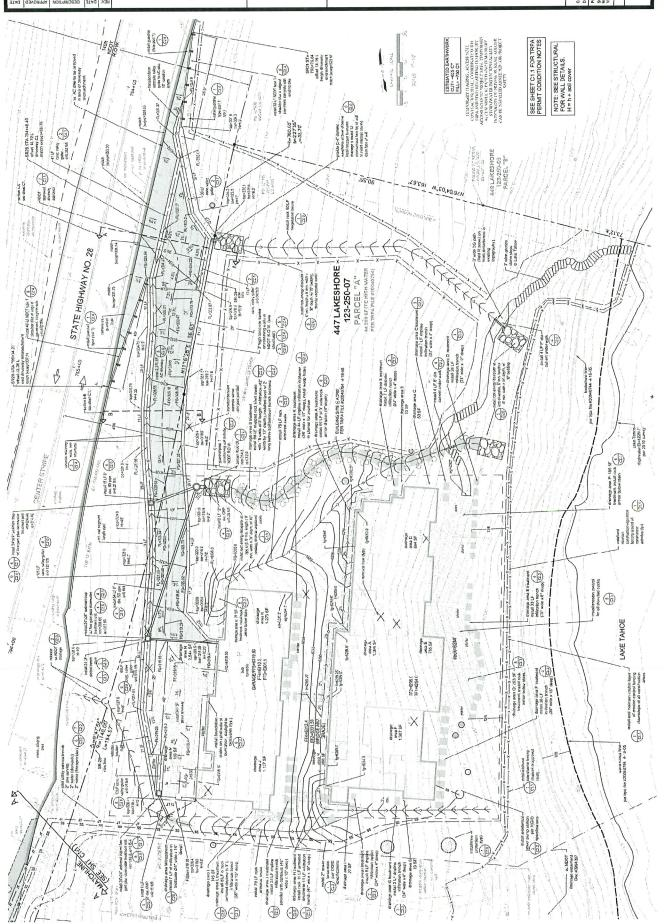


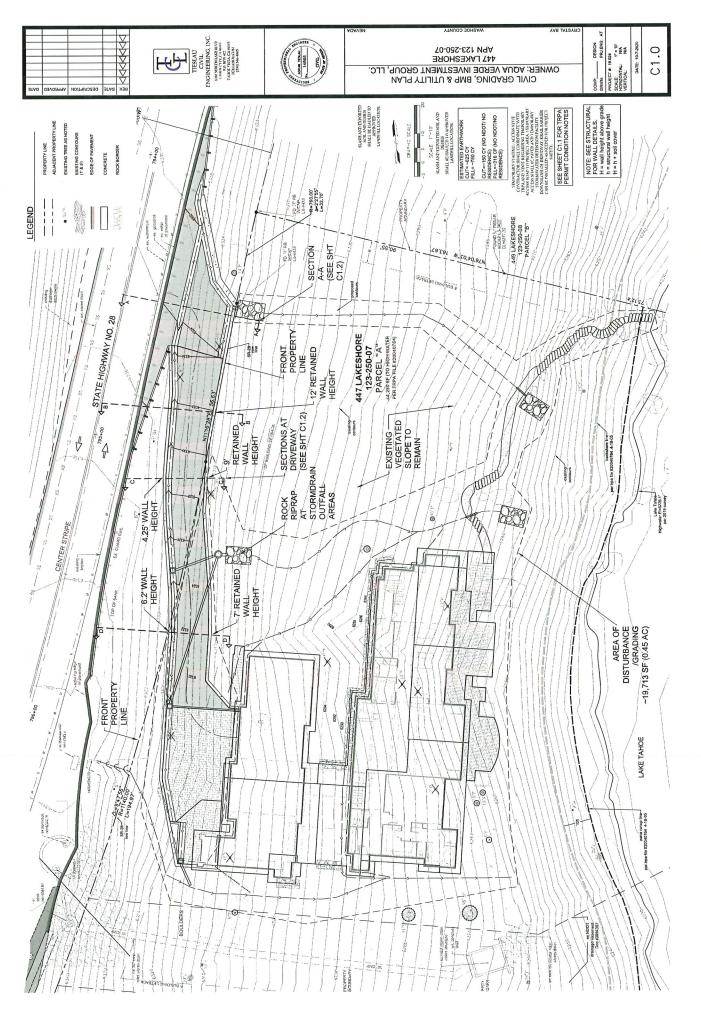




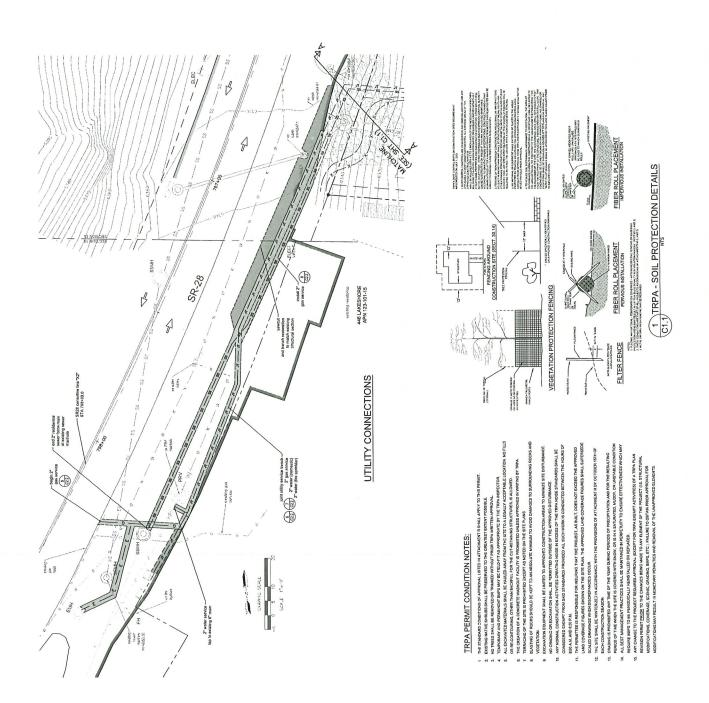
SOUND VERDE INVESTMENT GROUP, LLC.


AGY LEKESHORE

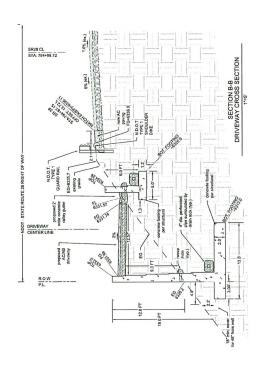


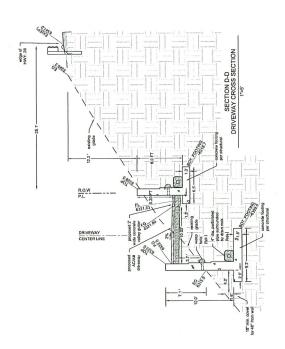


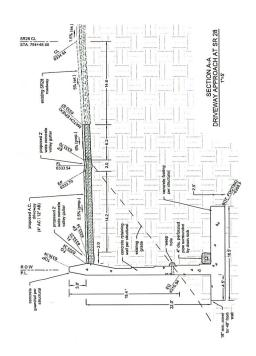


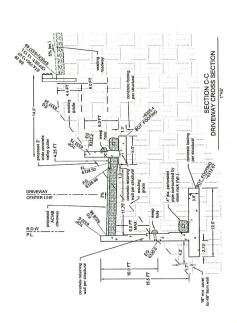


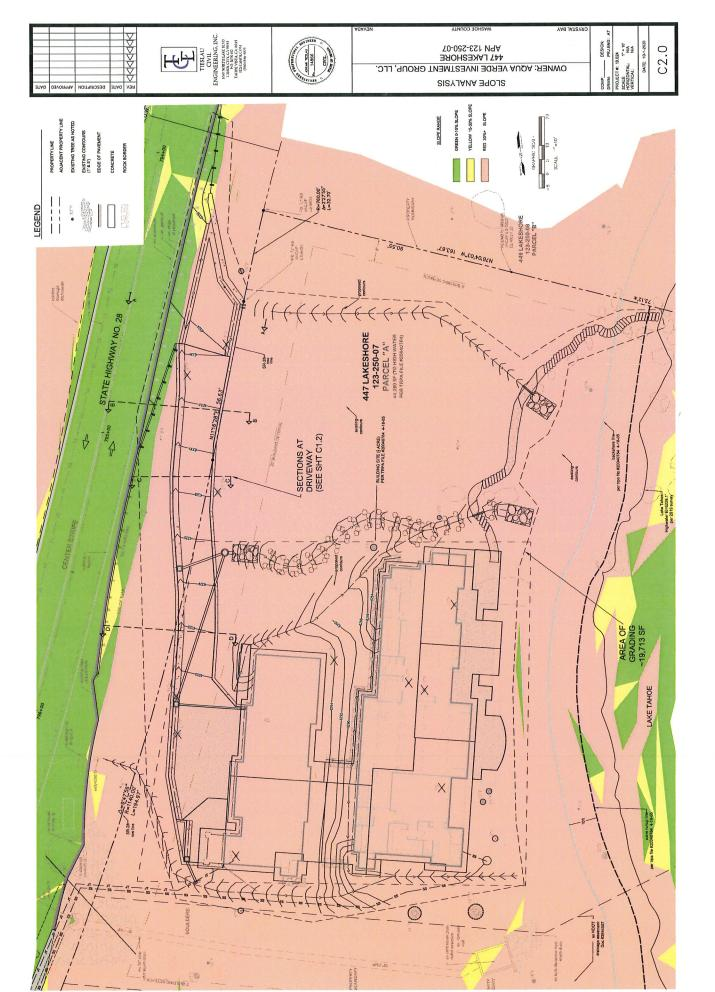


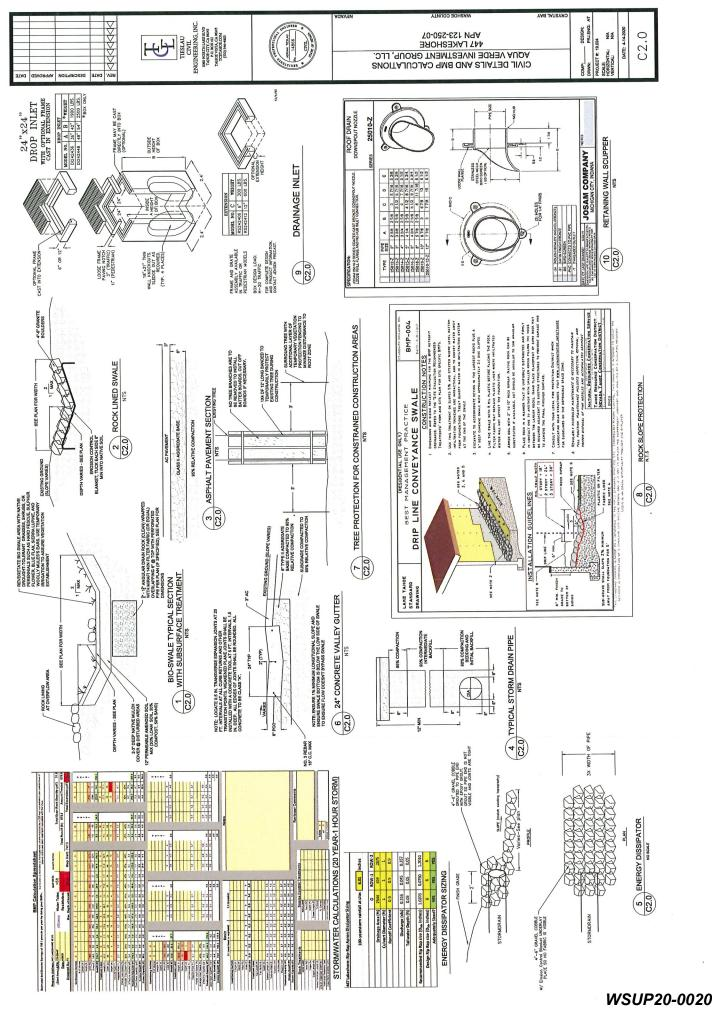




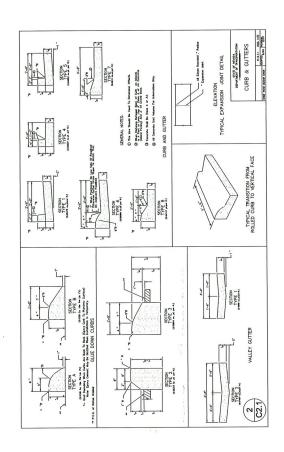





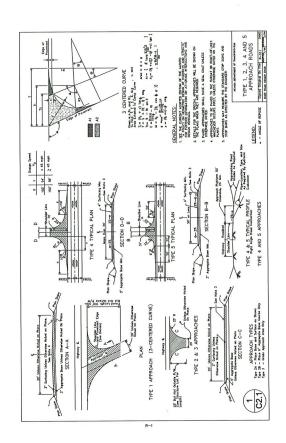


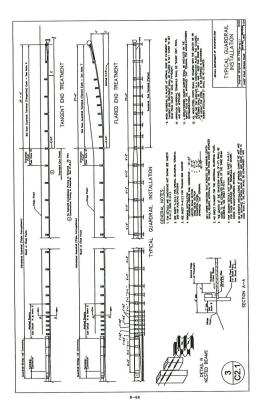










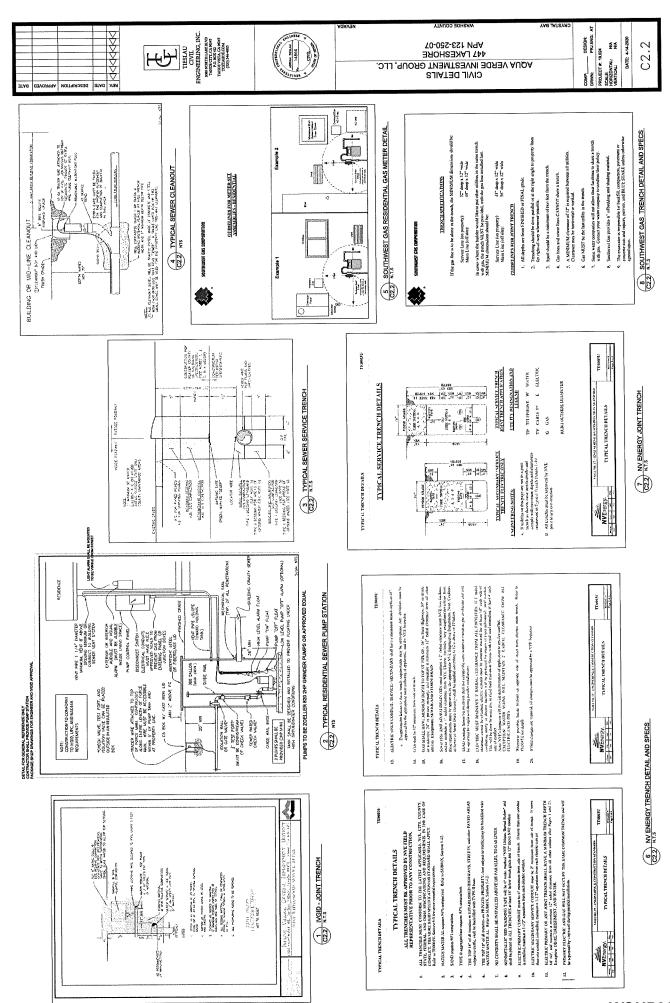



ULE MITOT S LOADS & LETTER

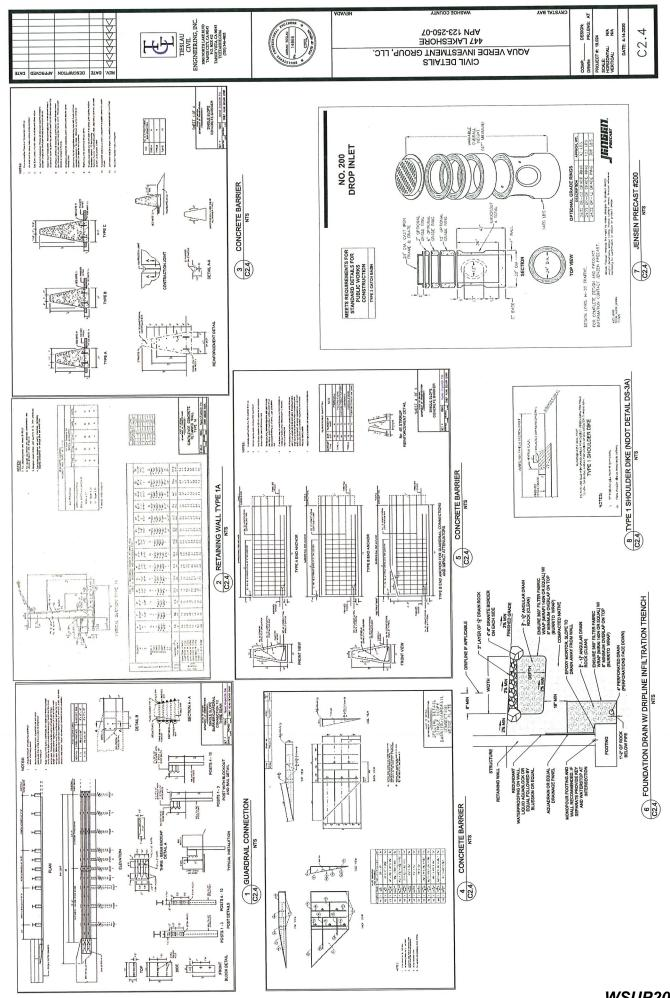
FILL

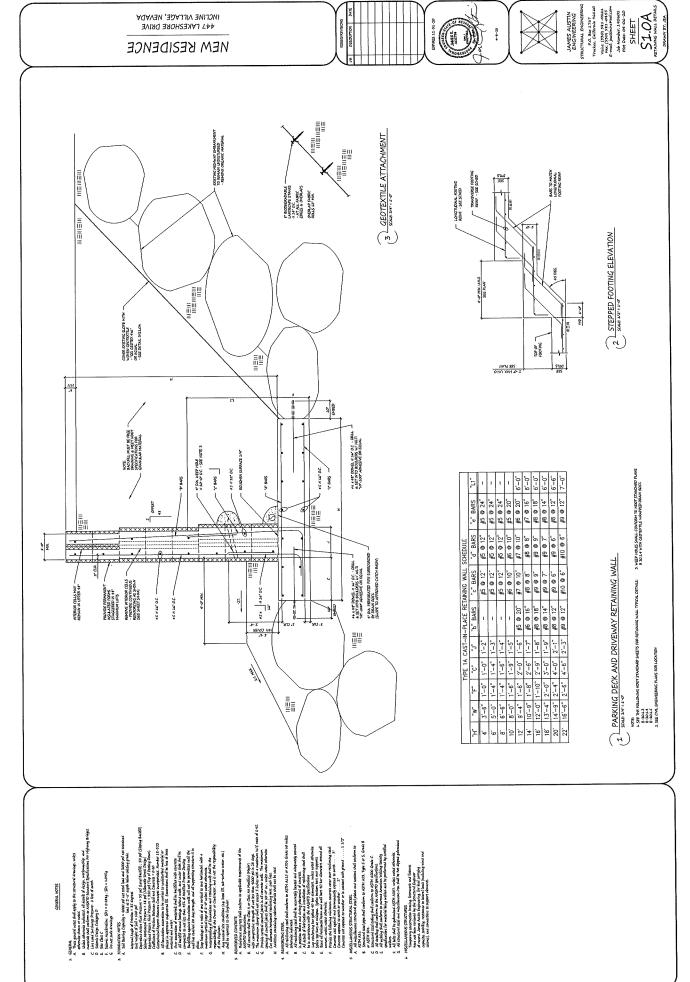
CATCH BASH PATTER WEST

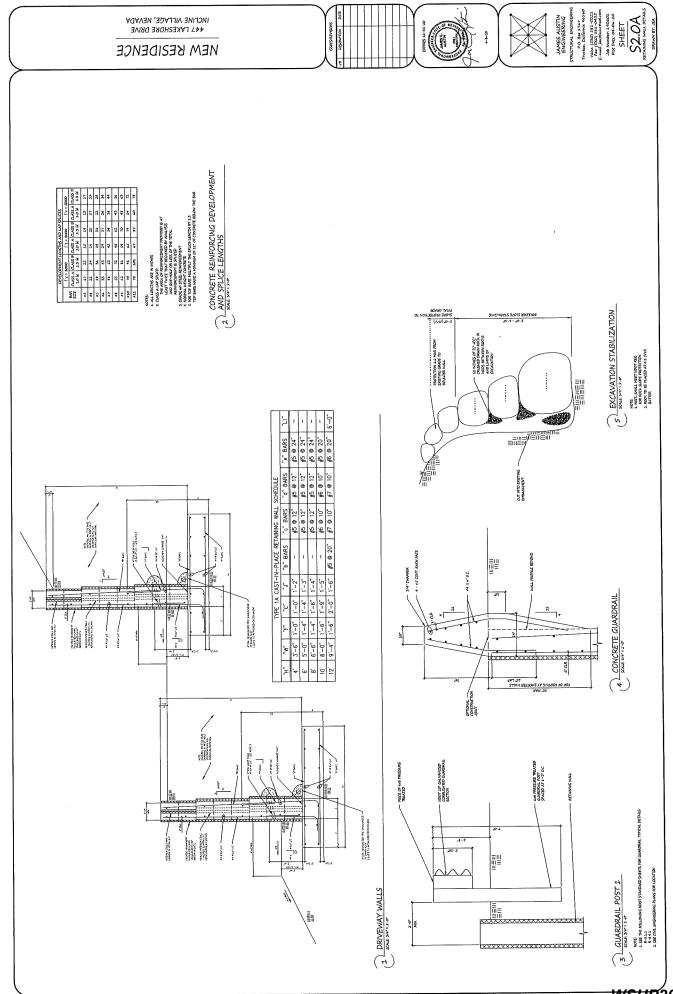
FAT CHANTO MET

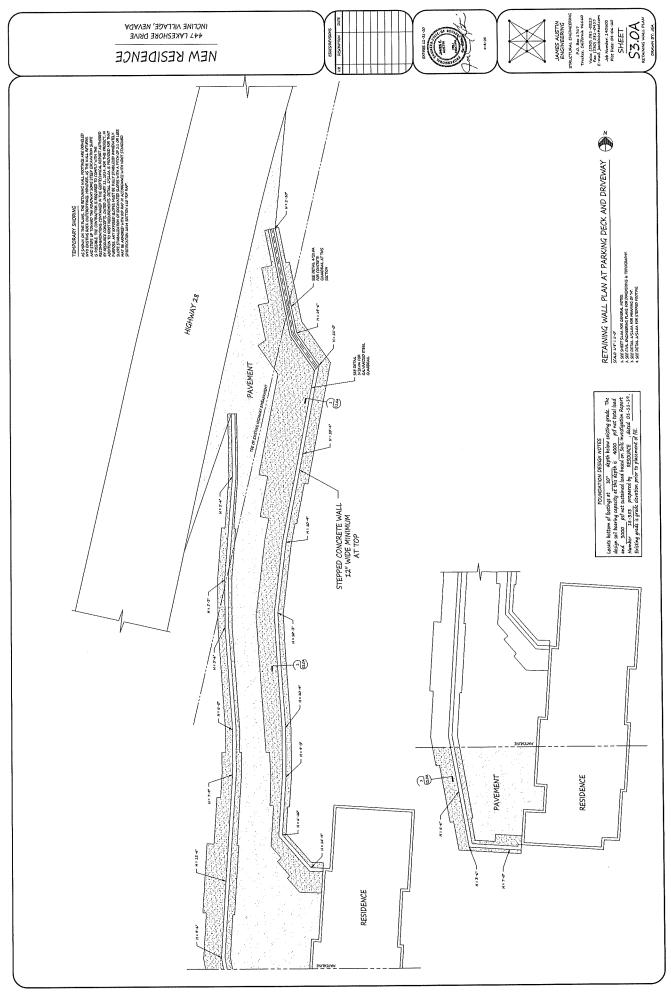


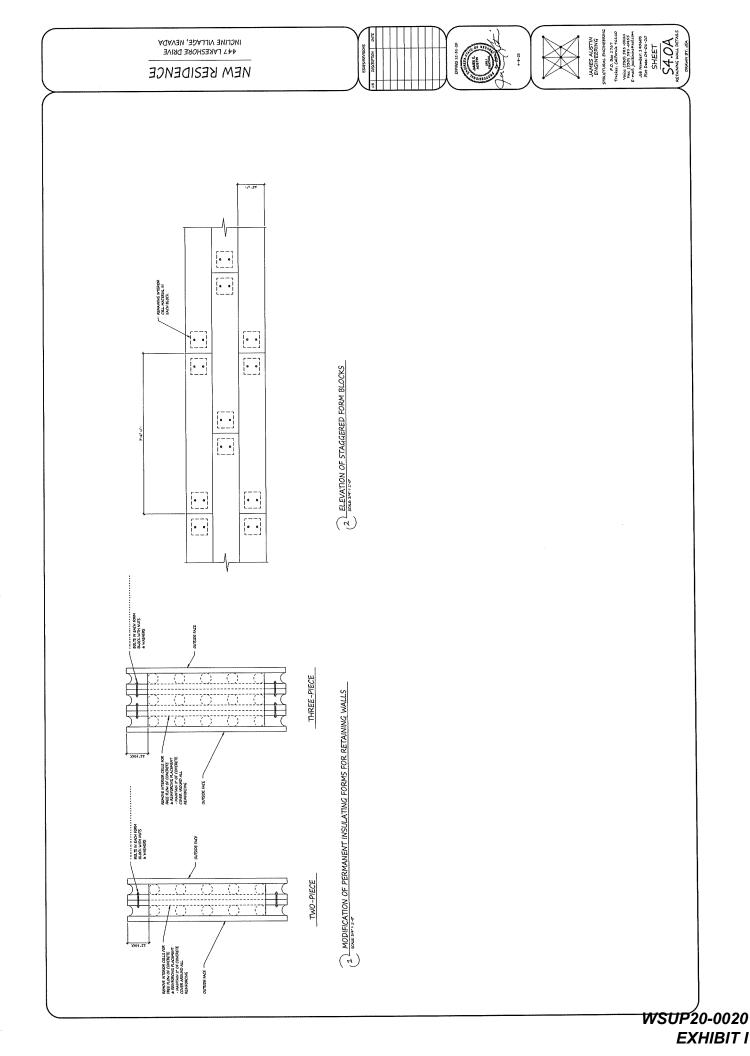


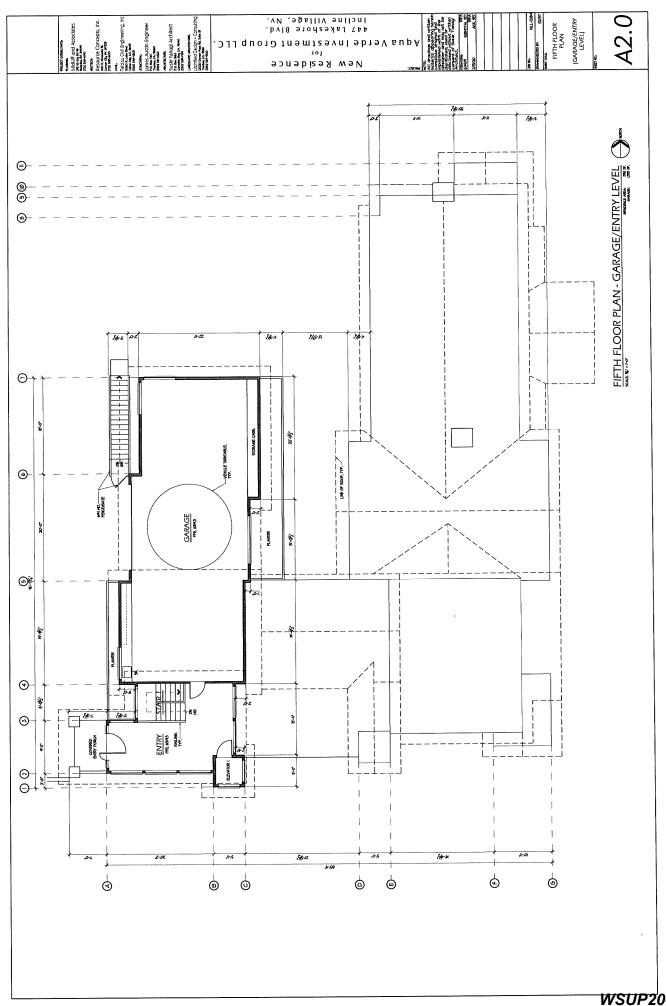


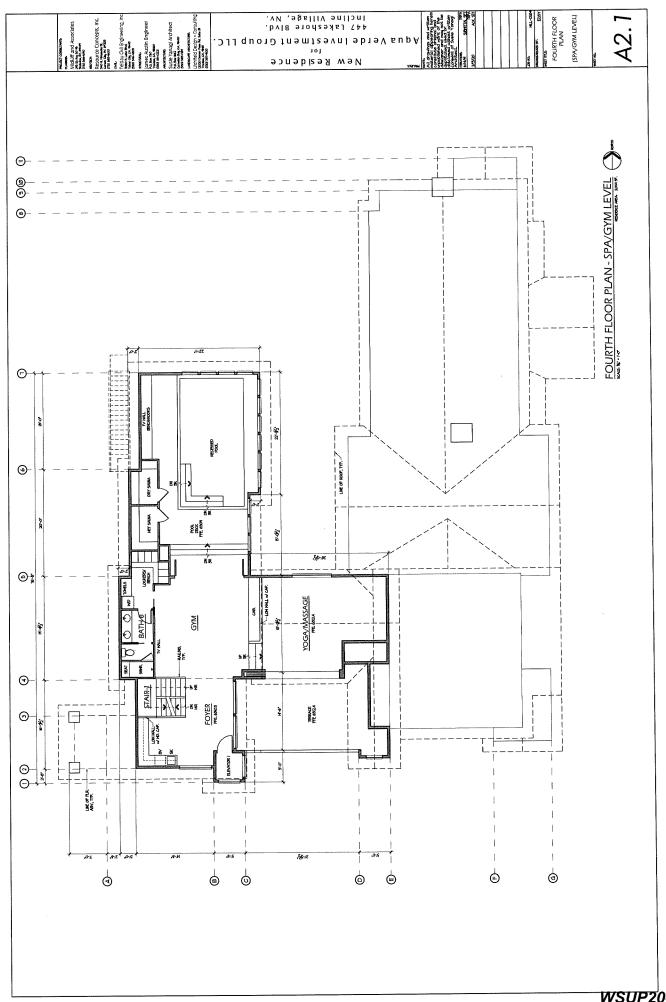


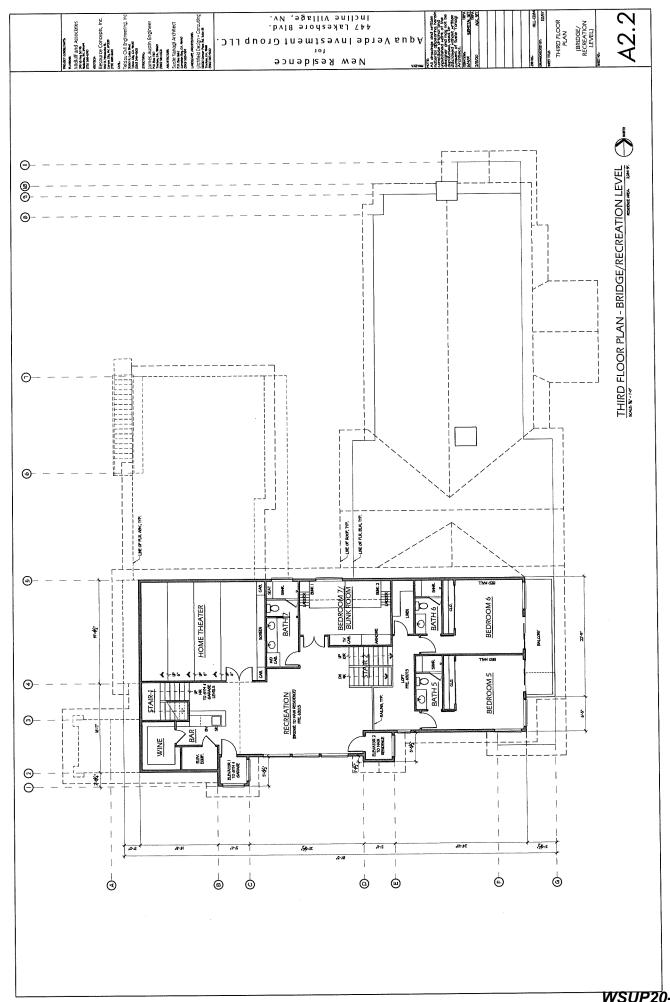


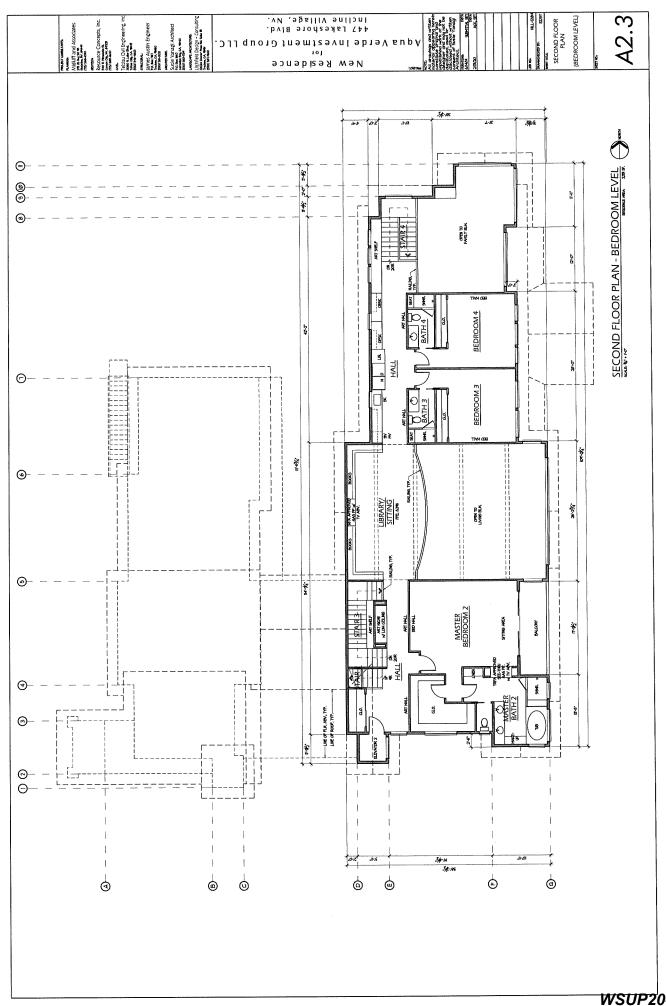


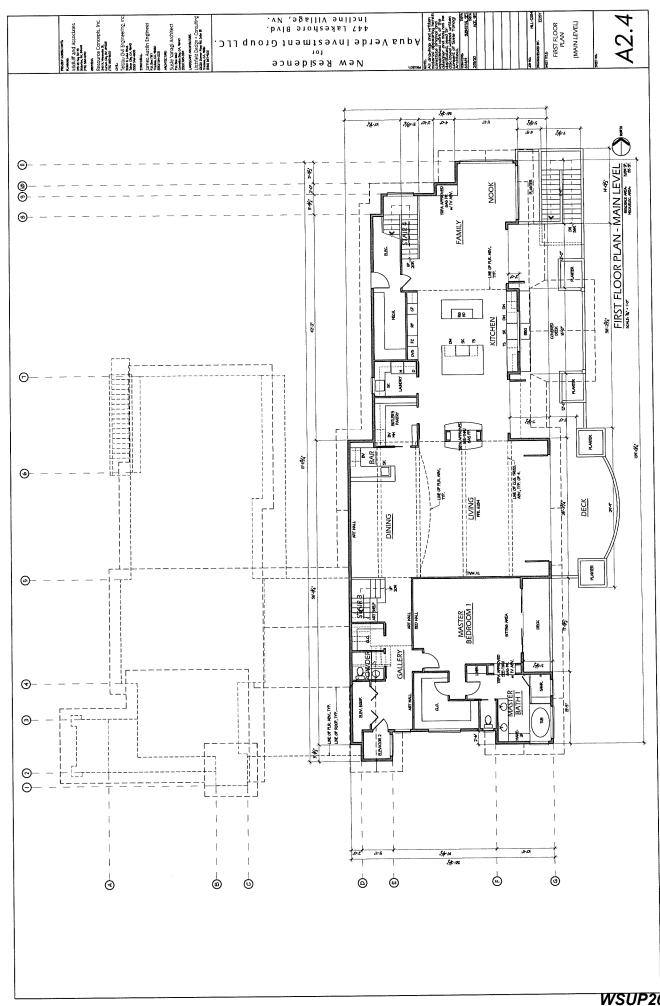


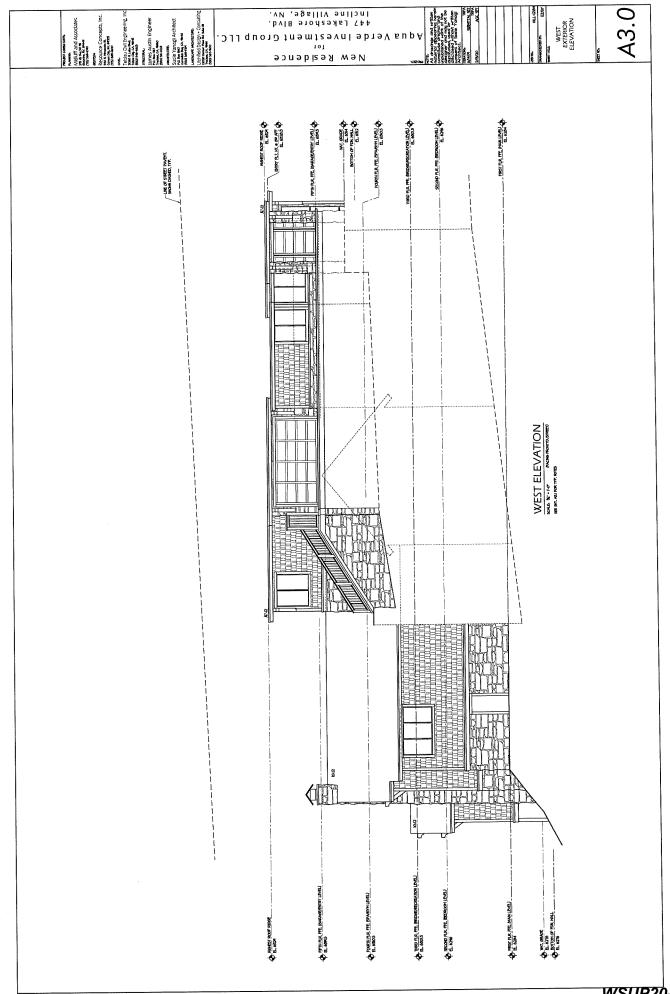


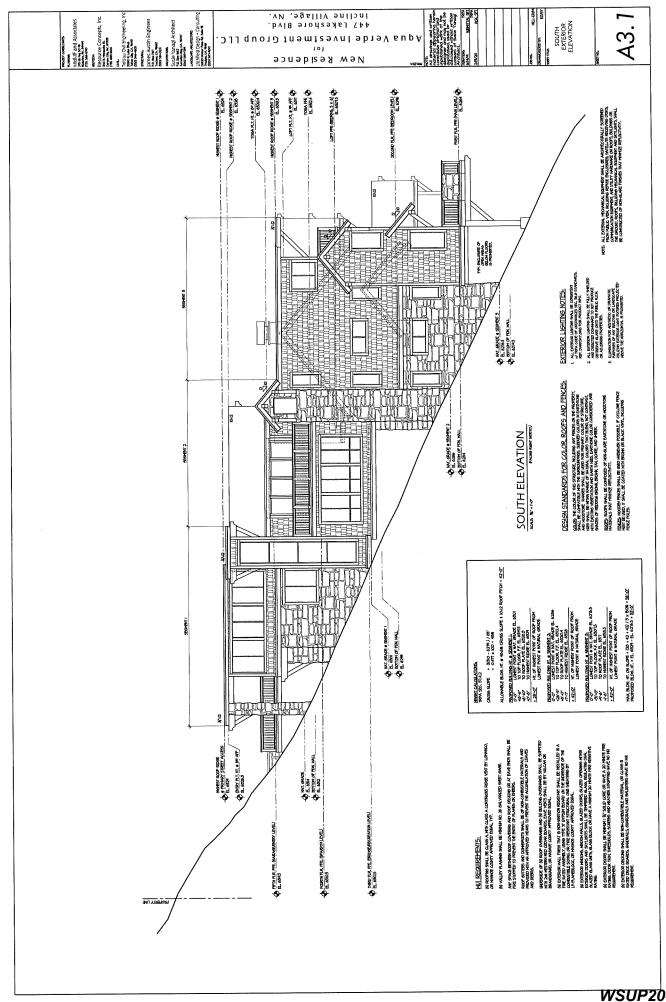


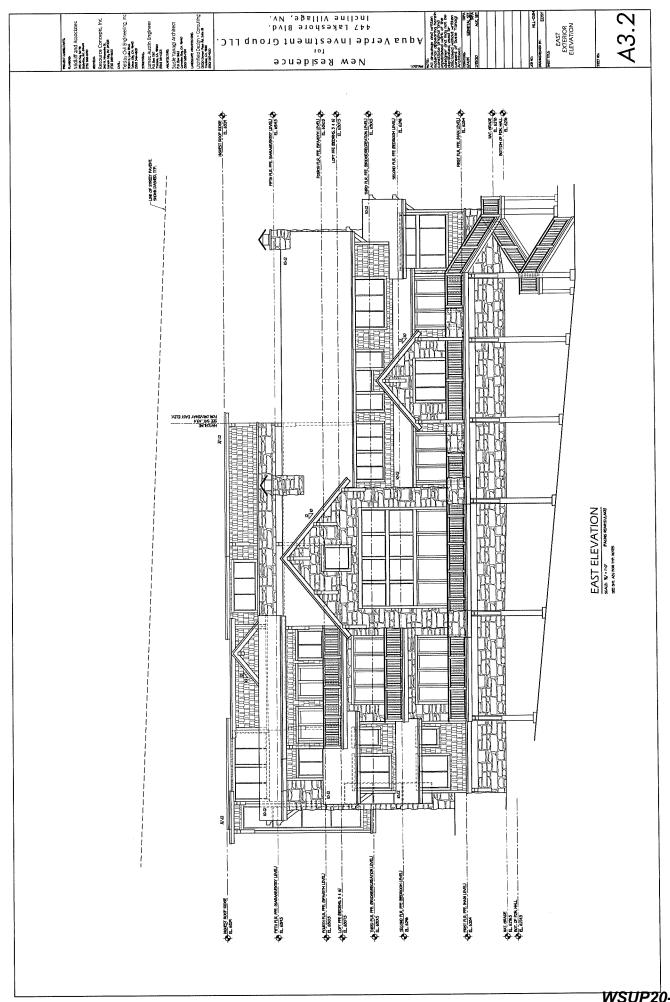


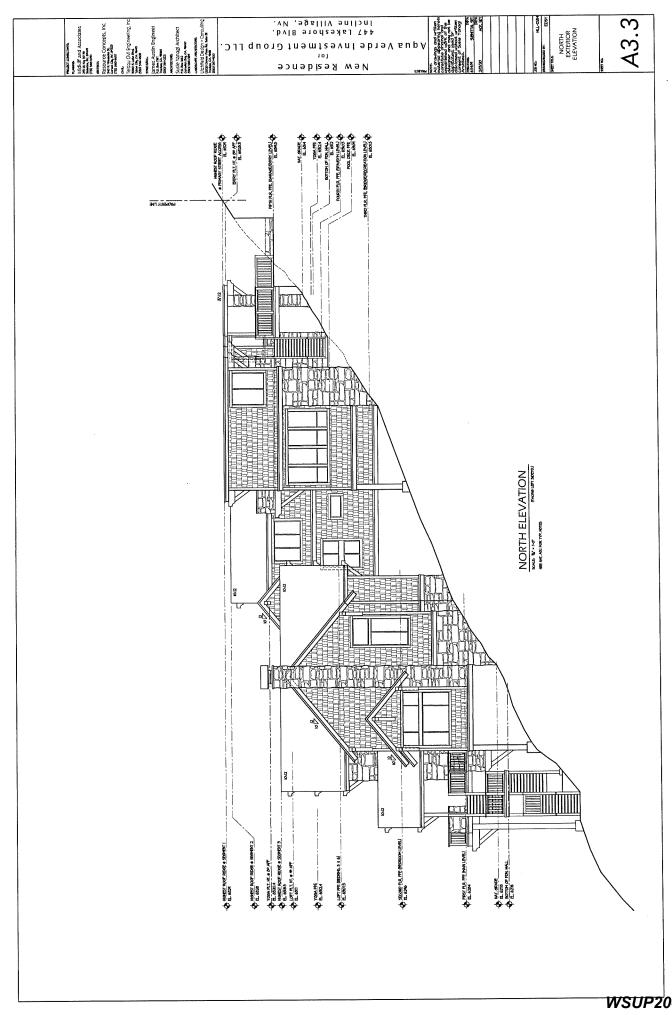


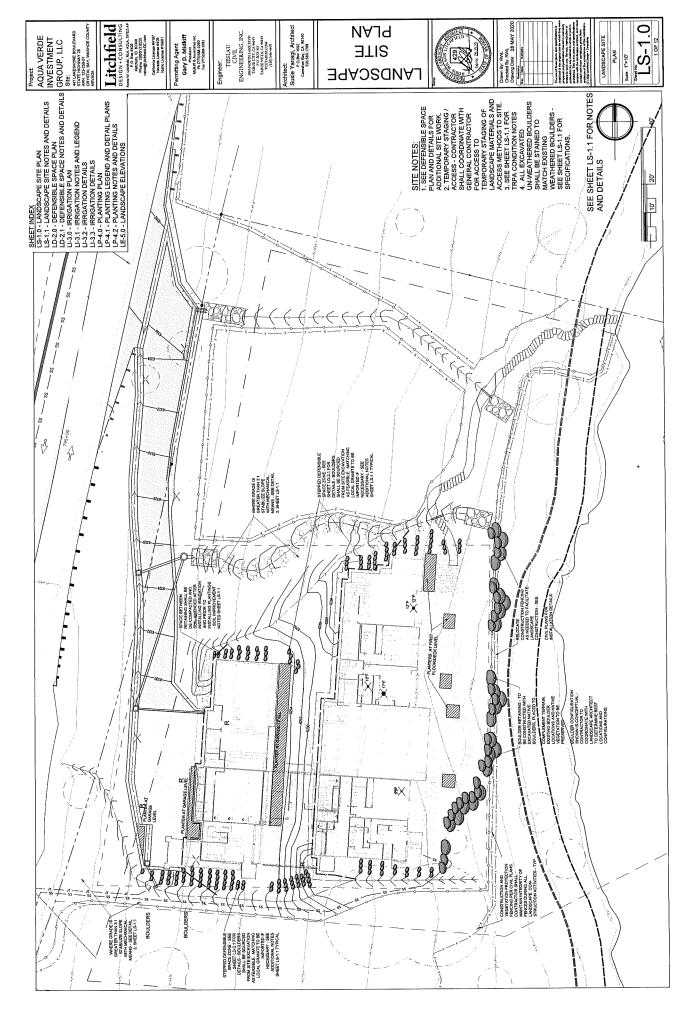


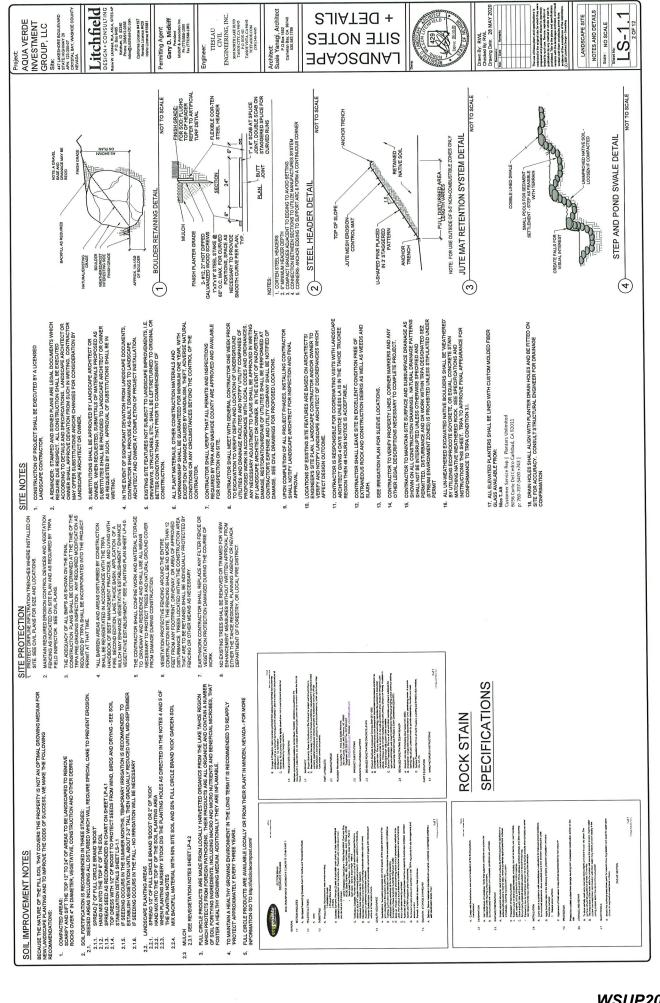


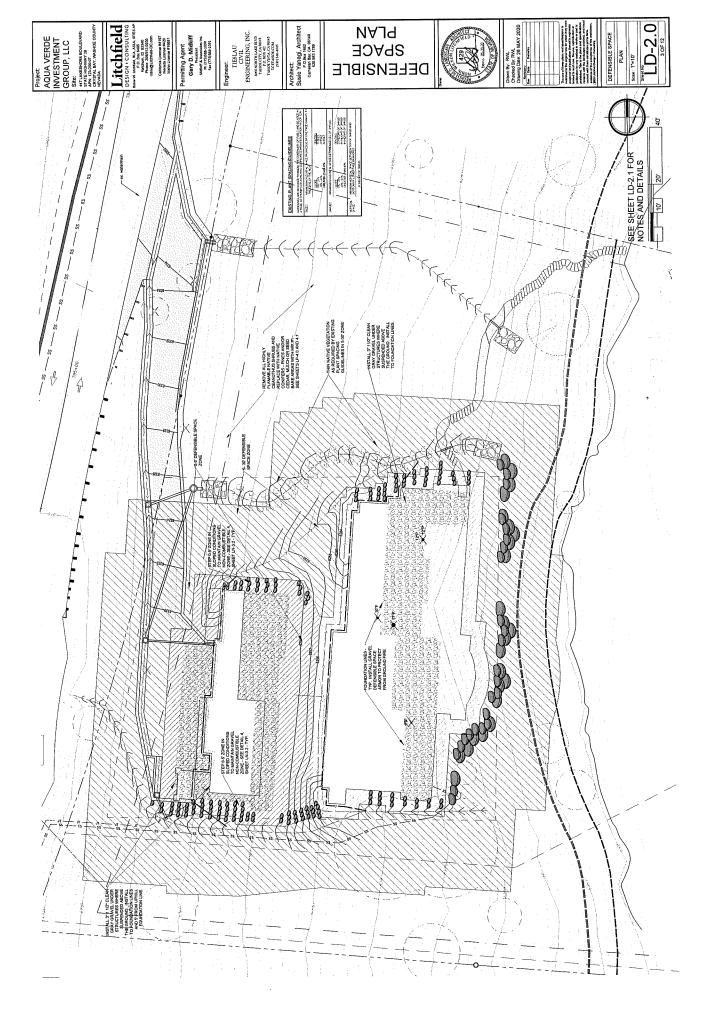












DEFENSIBLE SPACE NOTES CONTINUED

FIRE DEFENSIBLE SPACE IS ESSENTIAL TO MPROVE YOUR HOME'S CHANCES OF SHAWINGS AND MAINTER THE PERSONALE CARGE. IS THE BELFERY OUT CARGET TO CHANCE AND MAINTER THE STAND OF ANY OTHER THE STAND OF THE ST

0-5-FOOT NONCOMBUSTIBLE PERIMETER

- NO COMBUSTIBLE MATERIALS, INCLUDING WOODY VEGETATION OR WOODEN BOADERS FOR INFLITRATION SYSTEMS, ARE PERMITTED WITHIN 5 FEET OF ANY STRUCTURE.
- ROUTINELY REMOVE ORGANIC MATERIALS, SUCH AS PINE NEEDLES AND WOODY VESETAND, WHICH ACCUANLIATE INTO THIS ZOUE, ELIMINATING EASILY IGNATABLE PLELS NEARS TRINCTINES HELPS PREVENT BLIRNING BABE FROM STRATING A PIRE NEAR THEM.
 - USE INORGANIC MALCH OR WELL IRRIGATED HERBACEOUS
 WEGETAMON TO STABLILEZ HE SOIL IN THAS AREA, SHOULD A FRE IGNITE IN THAS
 AREA, THAS PRACTICE WILL HELP KEEP THE INTENSITY LOW SO NOT ENOUGH
 HEAT IS GENERATED TO IGNITE THE STRUCTURE.
 - REMOVE TREE LIMBS THAT ARE WITHIN 10 FEET OF CHIMNEYS, DECKS. AND ROOFS OF STRUCTURES.

5-30-FOOT ZONE

- DISCOMTINUOUS PATCHES OF ORGANIO MALCH SEPARATED BY THE REAL SAFE ORGANIO MALCH SEPARATED BY MANTENIA SAFE REMAINED SAFE OF A THEN MANCHARE HEIRE SAFE REMAINED WHITHIN SAFE TO A THE SAFE OF A SAFE ORGANIZED WHICH RED SAFE OF A SAFE ORGANIZED WHICH RESERVE AS EACH OF THESE GUIDELINES.
 - REMOVE PINE DEFFLAYER
 ANNUALLY BY MAY 1 EVERY SPRING AND DO NOT ALLOW THEM TO ACCUMULATE
 MORE THAN 1-2 INCHES IN DEPTH AFTER MAY 1.
- INDIVIDUAL SPECIMENS OR SMALL GROUPS OF WOODY VEGETATION SLICH AS TREES. AND WITH SHEWES AND SHIP SHEWES AND SHIP SHEWES AND SHIP SHEWES AND WOULD NOT ALLOW A FIRE TO TRAVEL RAPIDLY ACROSS THE AREA.
 - PLANTING LOW GROMING IRBIGATED HERBACEOUS PLANTS ARE PREFERED IN THIS MESS. SMALL LAWN RESSES WITHIN THE LEW, CLEM, AND OREEN ZONE SHOLLD BE NETER-SERSED WITH MATING GRASSES, FLOWERS, AS SHOLBS, TRANSTIONING TO TENDED MATINE VEGETATION BEYOND 20 FEET.

30+ FOOT ZONE

- ORGANIC MULCH AND VEGETATIVE LITTER SHALL NOT ACCUMULATE IN EXCESS OF 3 INCHES IN DEPTH IN AREAS MORE THAN 30 FEET FROM A STRUCTURE.
- THERAT AND SHOULD BE THINNED TO CHENTE SPACE OF AT LEAST TWICE THE HERAT OF THE CHENGES FINED BETWENT THEM, AT SOADMEL, SHARBS WITH AN ANEXAGE HIGHT OF FEETSHOULD HAVE DESTANGED OF AT LEAST 4 FEET THE THEM TO AT FEET SHOULD HAVE DESTANGED OF AT LEAST 4 FEET THEM TO THE DESTANGED OF AT LEAST 4 FEET THEM THE SHARBS CLIN OF SHARBS. THE SHARBS CLIP VEGETATION COWN TO THE SOIL SURFACE, BUT LEAVE THE ROOT SYSTEMS IN PLACE FOR EROSION CONTROL. DENSE STANDS OF SHRUBS AND TREES POSE A SIGNIFICANT WILDFIRE
- WITHIN THIS ZONE, TREES UP TO 14 INCHES DIAMETER AT BREAST HEIGHT (0BH)
 CAN BE READOURD WHITHOUT, A PERMIT, FOR TREES LARGER THAN 14 INCHES DBH,
 CONTRACT YOUR LOCAL FIRE PROTECTION ACENCY OR TIPPA TO HAVE THEM
 PERLALIFED AND MARKED FOR REMOVAL. TREE CANOPIES SHOULD BE SEPARATED ON AVERAGE BY 10 FEET
- CAN CARRY PIRE TO TALLER VEGETATION REMOVE BEACH ONCE THEE BRANCHES TO PALLER VEGETATION REMOVE BEACH AND LONGER THEE PRANCHES TO PALLER WITHOUT SCREENING ONE-HIND OF THE DIPPLIAL THE HEIGHT AND ANY WOODY VEGETATION GROWING UNDER THE TREE DIPPLIALS. LADDER FUELS CONSIST OF LOW LYING OR DEAD VEGETATION THAT

OHECKWITH YOUR LOCAL OR STATE FIRE OFFOLK, TO FERRER FIRE PROPERLY EACH CANDING MENT OF THE PERE PROPERLY EACH CANDING MENT OFFOLK REQUIREMENTS A REMANDATED FOR DESIGNATED OTHER, DEPENDING SPACE REQUIREMENTS ARE MANDATED BY WANDER CALLIFORM FOR THE SECURE CODE 4251. CONTINCT NORTH THE RESULT AS SOME CODE 4251. CONTINCT NORTH THAN ENERGY SOME CODE 4251. CONTINCT NORTH THAN ENERGY SOME CODE 4251. CONTINCT NORTH THAN ENERGY SOME CODE 4251.

OITE.
447 LAKESHORE BOULEVARD
574 TE HIGHWAY 28
APN: 123-250-07
CRYSTAL BAY, WASHOE COUNT
NEVADA Litchfield

FINISH

AQUA VERDE INVESTMENT GROUP, LLC

LOWGROWNG, IRRIGATED HERBACEC VEGETATION, SEE PLANTING PLAN

- A DEAD, AND DIVING CHOOND SUPPORTED IS AND ASSEMBLY PIELS MITHIN

 REDUCETURING COPP SUPPORTED IS AND ASSEMBLY ASSEMBLY THERE, NICHARLI BREADORD, LOOSE SURPACE HITTER,
 NICHARLI COMBO SING OF PALILI LEAVE ON BEATER IS THANKS
 NICHARLI COMBO SING OF PALILI LEAVE ON BEATER IS THANKS
 NICHARLI COMBO PROPERTIES SHALL BOTH OF ELEBE AS

 MEN THAN IN SOME TO PERFORM SUPPORT OF THE WEB TO BE THE THANKS TO BE THE THANKS TO BE SUPPORT OF THE THANKS THANKS TO BE SUPPORT OF THE THANKS TO BE SUPPORT OF THE THANKS THANKS TO BE SUPPORT OF THE THANKS THANKS TO BE SUPPORT OF THE THANKS THANK
 - DOWN LOGS OR STUMPS ANYWHERE WITHIN 100 FEET FROM THE BOLL WAY THE SOLL WAY THE SOLL WAY BUILDING OR STRUCTURE WITHIN BENEDOEDED THE SOLL SOLL COCKASIONAL (PRESS TATUS OF WELL STRUCTURE WAY OF THE SOLL STRUCTURE WAY OF THE SOLL STRUCTURE OF THE SOLL STRUCTURE OF THE SOLL STRUCTURES OR ON ROSEN TOWN ANY DISTRUCTURES OR ON ROADWAY SORLY THE STRUCTURES OR ON ROADWAY SORLY THE STRUCTURES OR ON ROADWAY SORLY THE STRUCTURES OR ON ROADWAY SORLY THE
 - THE AREA FROM OTO 5 FEET TROOK STRUCTURES SHOULD BE A MOVOMBUSTRESS SHOULD BE A TROUGHEST TROOK SHOULD BE A TROUGHEST SHOULD BE A TROUGHEST SHOULD BE A TROUGHEST SHOULD S
 - WITHIN THE REZUCED FUEL ZONE, ONE OF THE FOLLOWING FUEL THE AND THE AN

Sa. REDUCED FUEL ZONE: FUEL SEPARATION

CLEARANCE DISTANCES BETWERT VEGET TINON WILL DEFEND ON CLEARANCE DESTANCES BETWERT VEGET TINON WILL DEFEND ON STATES, AND DOTHER HELL GABLIZHON, AND THE BRIEFLE, CHEMICAL CONTENT, ETC.) PROPERTIES WILL GREATER FIRE HELLS. TOR EXAMICE, RECORDER SANCHING LANGER HELLS. TOR EXAMICE, REQUERING WILL SERVANCION BETWERN INVIDUAL YEERS, AND GARRIERS OFFICE SHOWING LANGER MANNO LANGER SANCHING WITH SERVANCION BETWERN INVIDUAL HELD AND CHARGE MANNO LANGER INVIDUAL HELD AND THE TRATES AND CHARGE TO AND THE PROPERTY AS AND CHER PORT, CARREST WIND WE RETAIN THE PROPERTY AS AND CHER POWER. HOWER, CHARGE ON HEIGHT, HOWEVER, HOWER OWNERS IN HEIGHT WHICH THE SOLL AND OTHER FORD SERVED SERVE

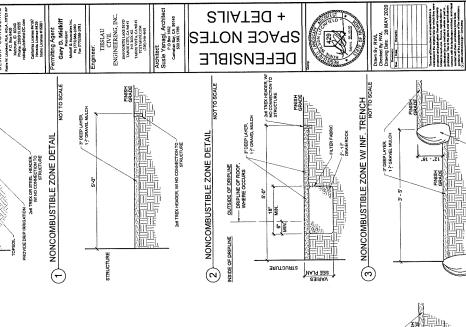
5b. REDUCED FUEL ZONE: DEFENSIBLE SPACE WITH CONTINUOUS TREE CANOPY

GENERALIV, REMOKA TAL USPACE PUEL GENERAL FINAM VIOLES
WHEIGHT, SHOWLE SPECIALISING FREES OR OTHER WEGETATION
MAY BE RETALINED ROWIGED THEY ARE WELL SPACE SPECIAL
WELL-PRUNED, AND GENERAL CONNICION THAT AVOIDS SPEED OF
PRE TO OTHER WEGETATION OR TO ASTRUCTURE, SHOWLE LOWER
JUNBO OF TREES TO AT LEAST FEET IN TO 15 EET (OR THE LOWER
HAZARDS, SUCHA AS STEEPERS ADORS OF MOMES SEVERE FIRE
HAZARDS, SUCHA AS STEEPERS ADORS OF MOMES SEVERE FIRE
THIS RANGEL.

J'DEEP LAYER.

GRADE 12. - 18'

'REDUCED FUEL ZONE, THE AREA THAT EXTENDS OUT FOR A DISTANCE OF NOT LESS THAN 30 TO 100 FEET AWAY FROM THE BUILDING OR STRUCTURE (OR TO THE PROPERTY LINE, WHICHEVER IS NEARER).



+ DETAILS

LD-2.1

STEPPED NON-COMBUSTIBLE ZONE DETAIL NOTTO SCALE

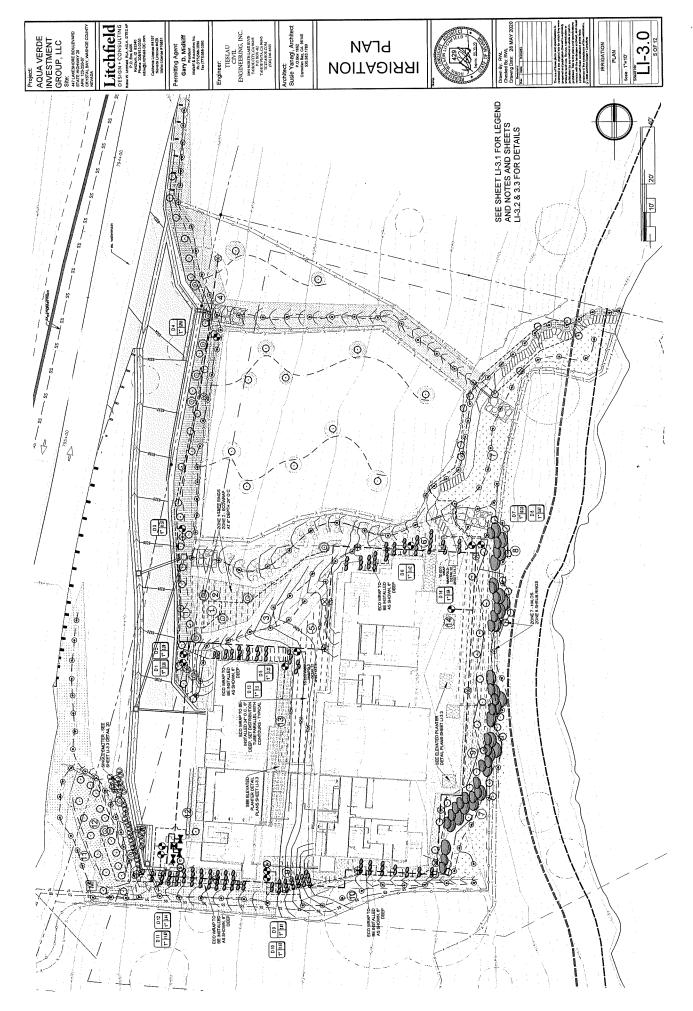
4

STEPPED NON-COMBUSTIBLE ZONE DETAIL

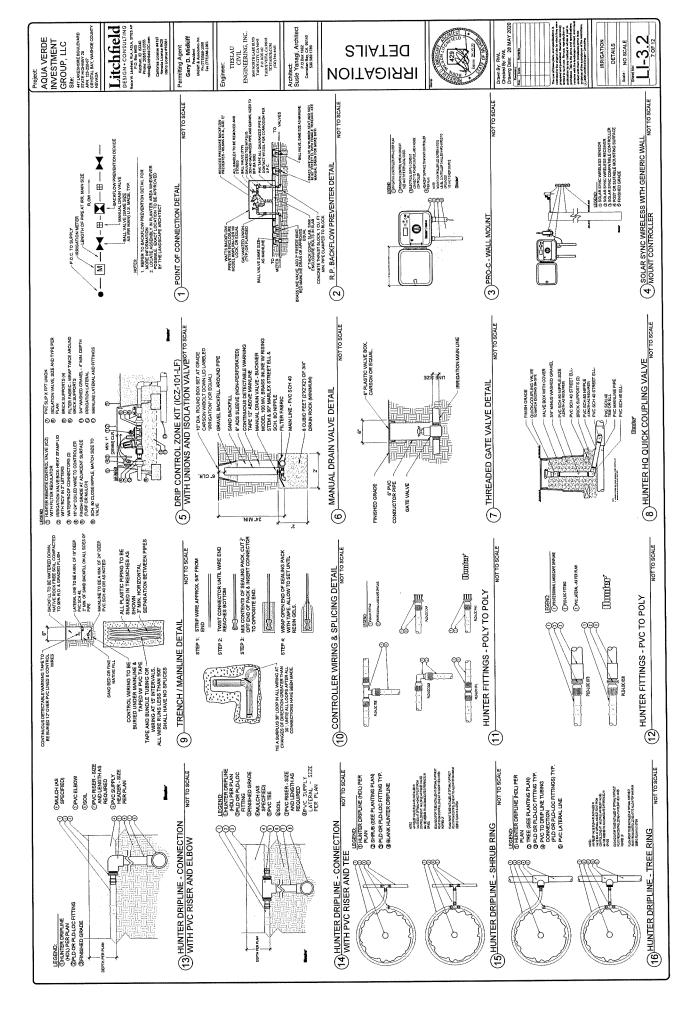
(S)

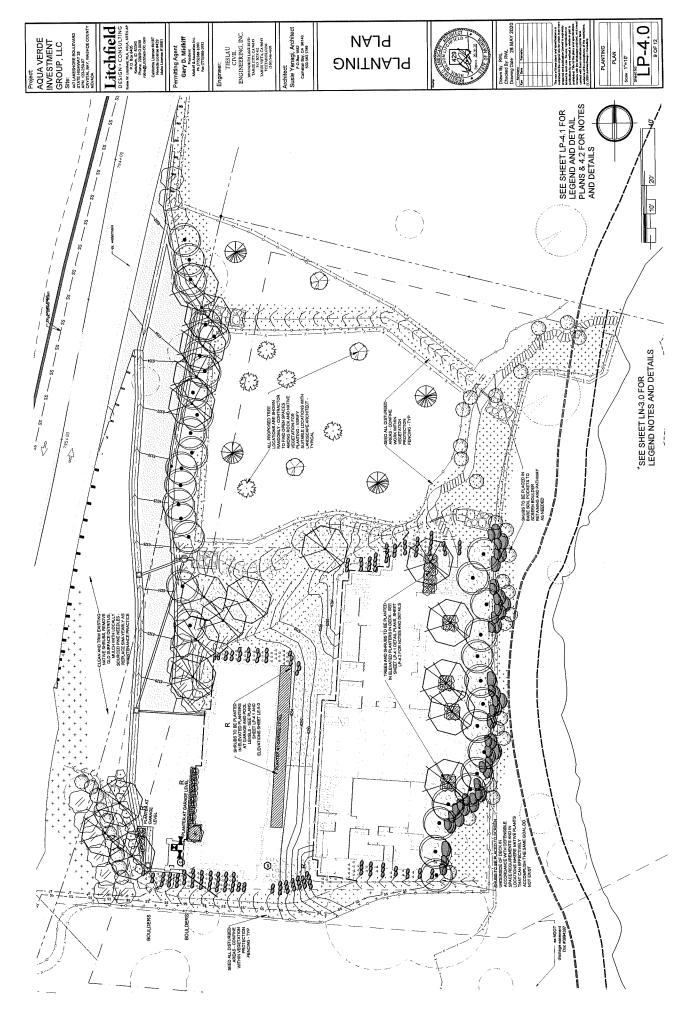
NOTES AND DETAIL

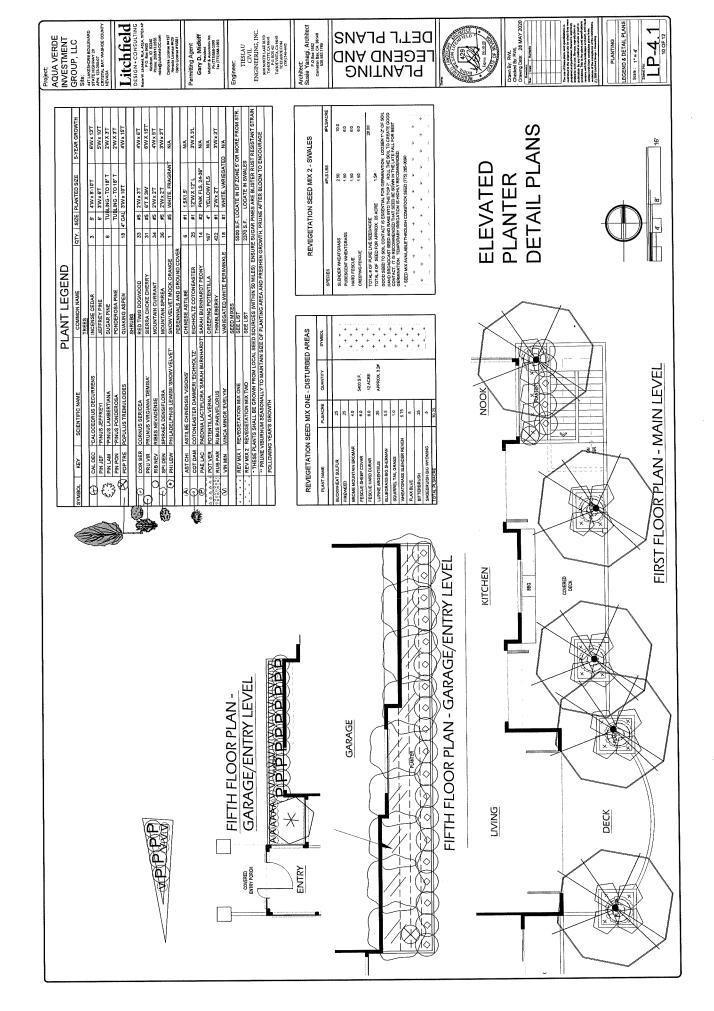
18-24" DIAMETER BOULDER - BURY } DEPTI




Project AOUA VERDE	INVESTMENT	GROUP, LLC	447 LAKESHORE BOULEVARD STATE HIGHWAY 28	APN: 123-250-07 CRYSTAL BAY, WASHOE COUNTY NEVADA		Litchheld		Rateurn, ID 83340 Phone: 206/913 0355 rable@Lithfeld-DC.com	California License #4197 Neveda License #429	The state of the s	Gary D. Midkiff	Middlf & Associates Inc. Ph (775)546-1090	Yout-decision and	ατρ Engineer. TIESIAU	CIVIL ENGINEERING, INC.	MANOECITY, CA 904 5 TARGE CITY, CA 904 5 TO GITX 45 TO GITX 45 TO GITX 45	TCETANOE.COM (330)546-4603	Architect: Susie Yanagi, Architect	Carnellan Bay, CA 95140 S30 S83 1789	 		S	LE	OJ DJ	Ν			429			ENTS Checked By: RML		NB N		ND AT The control of	Pages of the expectation of the subsequence.	SET UP NOTES AND LEGEND	10, 10,	LL-3.1
IRRIGATION FGFND	L OTY.	M METER - VERIFY EXISTENCE AND LOCATION - SEE CIVIL PLANS - 2" SUPPLY @ STREET] POG - POINT OF CONNECTION - LOCATE SOURCE FROM JOINT TRENCH 2"	AS REQD	DAGNILOW TREVERNION DEVICE - WILKING J 712 TELEGOLOGIST - 1200012	PER IVGID DETAIL - WAYTER CONNECTION DETAIL" - MUELLER \$* CURB STOP VALVE ON \$* SCH 40 PVC IN 65 BOX MARKED 'IRRIGATION'		(c) 1 WALL-MOUNTED CONTROLLER - HUNTER PROCE MODULE TO EXPAND TO 16 STATIONS PLUS ONE PCM-300 MODULE TO EXPAND TO 16 STATIONS	A 120 VAC CONTROLLER WITH WASS WIRELESS SOLAR-SYNC SENSOR RECEIVER		(例) 1 WARELESS SOLAR-SYNC SENSOR - INSTALL ON WEST END OF 4TH FLOOR DECK		WINDOWS	14 BALL VALVE - WATTS FBV-4 BALL VALVE (OR APP/D EQUAL) @ POC SIZE AS REQID	♦ 13 QUICK COUPLING VALVE- HUNTER HQ44LRC - SPACE AT 50' INTERVALS 1*	14 IRRIGATION VALVE - HUNTER DRIP ZONE ICZ - 101-LF - 40 LOW FLOW KIT 1*	S ECO-ID - ECO INDICATOR - INSTALL AT FAR END OF ECO WRAP ZONES	(4) 155 APX. HALD SPRAY MICRO-SPRAYS - LOCATE AND ADJUST RADIUS UP TO 11.5 TO COVER	() 50 SINGLE DRIP EMITTER HE-20-T THREADED POINT SOURCE EMITTER	· ·		HUNTER DRIPLINE (HDL-GG-CV) SHRUB RING - DETAIL 15 SHEET LI-3.2	HUNTER DRIPLINE (HDL-06-CV) TREE RING - DETAIL 16 SHEET LH3.2	HUNTER DRIPLINE (HDL-06-CV) SPECIMEN TREE RING - DETAIL 17 SHEET LI-3.3	UB 12 VALVE ID BOX		### 800 LF SCHEDULE 40 PVC MAINLINE AT 981 CM GRADE - LOOPED 11/4" ADAR AND AT 48 BEI CM GRADE - SIPE AS MERIFID 3" AND 1"	SCHEDULE 40 FVC CATERAL LINEAT 18 BELOW GRADE HUNTER ECO WRAP DRIP LINEAT 6" BELOW GRADE	2750 LF HUNTER TWRE-TOOHDL- BLANK DRIPLINE SUPPLY TO RINGS AND HALO SPRAYS 1727 50 LF SLEEVES • SCHEDULE 40 PVC SLEEVE, 4" UNLESS OTHERWISE NOTED ON PLAN- 4"	DEPTH RECYD FOR LINE TYPE NOTES:	1. THIS DESIGN IS DIAGRAMMATIC, ALL PIPING, VALVES, ETC., SHOWN ARE FOR DESIGN CLARIFICATION ONLY. 2. INSTALL CONTROLLER AND RAIN SENSOR RECEIVER ON WALL UNDER MAIN ENTRY/DEMAINS AND MAIN WALL IN PROFESSION.		A INSTALL RESSURE REQUIRED IF WHEN PRESSURE AND FLOWS DON MEET WINNIAW REQUIRED WAS TO THE WHITE OF THE OFFILE STATE OF THE SHOWN PER VALUE AND STALL RESSURE REQUIRED TO THE WAS TO THE BETTER OF THE OFFILE STATE OF THE SHOWN PER VALUE AND STALL STATE OF THE STATE O	AND KOTTE VANUEL DRAIN VALVES AT ALL LOW POTRY IN HARD PIPE PORTIONS OF SYSTEM. 5. INSTALL MANUAL DRAIN VALVES AT ALL LOW POTRY IN HARD PIPE PORTIONS OF SYSTEM. 6. TO WINTERIZE SYSTEM INSTALL CHAMPION MANUAL DRAIN VALVE OR DECLAL WITH FORS HANDEL AT VALVE MANIFOLD.		DRAIMS AT THESE LOWPOINTS WITH GAMEL SUMP ELLOW. 8. FLOW RATE AT POC IS UNKNOWN AND ASSUMED TO BE ADEQUATE TO SUPPLY DESIGNED DEMAND 9. PIPE SELES HOWN ARE APPROXIMATE - CONTRACTOR TO ADJUST PIPE SZING FOR PITMUM ELLOW AND PRESSURE. 9. PIPE SELES HOWN ARE APPROXIMATE - CONTRACTOR TO ADJUST PIPE SZING FOR PITMUM FOLKS IN A DIVIDENCE OF THE STORM FOR THE PIPE SZING FOR THE STORM FOR THE PIPE SZING FOR THE STORM FOR THE PIPE SZING FOR THE STORM FOR THE SZING FOR THE STORM FOR THE SZING F		TO THE MAINTENANCE OF BELEVATION OR MORE OCCURS IN ONE ECO-WRAP ZONE, ADDITIONAL AND VALUES WILL BE REQUIRED. REQUIRED.	
DELIVERY METHOD - SHEET-DETAIL	SERVICE COLLEGE AND SERVICE AN	SHEET LI-3.3 DETAIL 25	T AND MAINTENANCE SHEET LI-3.2, DETAIL 23	T AND MAINTENANCE SHEET LI-3.2, DETAIL 23	SHEET LI-3.2, DETAILS 19 - 21	SHEET LI-3.2, DETAILS 19 - 21	SHEET LI-9.2, DETAILS 19 - 21	T AND MAINTENANCE SHEET LI-3.2, DETAIL 23	7 SHEET LI-3.2 AND 3.3 DET.15,17	SHEET LI-3.2,3, DET'S 15,16,19 - 21	T AND MAINTENANCE SHEET LI-3.2, DETAIL 23	ENANCE, ELEVATED BED SHEET LI-3.2, DETAILS 19 - 21	T AND MAINTENANCE SHEET LI-3.2, DETAIL 23	CIAL INSTALLATION NOTE SHEET LI-3.3, DETAIL 18	EE SPECIAL INSTALL NOTE SHEET L13.2, DETAIL 17, 18	RRIGATION NOTES - CONTINUED	12. AT VALVES, BOTH WIRES SHALL BE BROUGHT INTO VALVE BOX AND SHALL HAVEA NEXCESS LOPO OF 22" BEFORE BEING. SPLICED INTO THE SOLENOID PIGTALLS USING PENTITE.	COMNECTORS.	13. AF LEN VALVES FAVE BEEN INSTITUCE, LES OF AL INVINCINCE. FOR LEAKS AT FULL LINE PRESSURE FOR A PERIOD OF TWO HOURS WITH COUPLINGS EXPOSED AND PIPE SECTIONS CENTER.	LOADED, BEFORE TESTING, FILL LINE WITH WAYTER FOR AT LEAST 24 HOURS, PROVISIONS SHALL BE MADE FOR THOROLIGHLY BLEEDING THE LINE OF AIR AND DEBRIS.	CORRECT ALL DEFECTS AND RETEST.	TRPA NOTES	IRRIGATION MUST BE APPLIED TO ALL SPECIFIED PLANTS TO ENRIGH DE COMPACTOR SYALL	ENSURE ERGUMITANTES AND SOFTEMENT OF STREAM CONTRACTOR SPACE PROVIDE RECOURTER MAINTENANCE TO ENSURE EFFICACY FOR: SPRAY FOR GROUND COVER DRIFF FOR SHRUBLES, FLANTS AND THESE CANTERCTOR TO AT JUST IRSTIGATION TO AVOID RINGH.	OVERSPRAY, EXCESSIVE WATER CONSUMPTION, AND WATER FLOW ON ADJACENT PROPERTY. REGULAR AMINIFEMNOE REQUIRED. CHECKING ADD. REPAIRING. AND RESETTING TYPE AND SUPPLY TO	DESIGNED HYRDOZONES, ALL IRRIGATION SHALL APPLY TO THE TRAN CODE OF ORDINANCES AND COMPLY WITH THE TRAN HOME IN ANY COMBLY WITH THE TRAN THOSE OF THE TRANSPORT	AMUNICATINE SUSTRUCTIONS, IRRIGATION REQUIRE FOR YOUNG PLANTS IN BACKSHORE UNTIL ESTABLISHED.	CONTRACTOR SHALL PROVIDE REGULAR MAINTENANCE TO ENSURE EFFICACY FOR FROUND COVER AND SEEDED AREAS MICROSPRAY FOR GROUND COVER AND SEEDED AREAS	DIRECT EMITTER DRIP FOR TREES, SHEUBS AND FREFINIALS "CONTRACTOR TO INSTALL AND ADJUST IRRIGATION TO AVOID RUNGH-OVERSPRAY, EXCESSIVE WATER CONSUMPTION, AND	WATER FLOW ONTO ADJACENT PROPERTY. *SYSTEM SHALL INCLUDE A SMAPT CONTROLLER WITH AUTOMATIC CLIMATE ADJUSTMENTS FOR RANFALL, FREEZING TEMPERATURES	AND SOLAR PERIOD CHANGES. *RECIULAR MAINTENANCE REQUIRED, CHECKING, ADJUSTING, REPAIRING, AND	RESE LINE ITE AND SUFFIT OF DESIGNATOR OF SECURITY OF SUBJECT OF S	INSTALLS IS IN THE INDUSTRY STANDARDS AND INVESTIGATION INSTRUCTIONS. "SYSTEM SHALL BE INSTALLED TO SPECIFICATIONS FOR COLD CLIMATE ENVIRONMENTS WITH WINTERIZATION AND AUTOMATIC	SPECIAL ZONE NOTES - #S 9 11 12	THE IRRIGATED ELEVATED PLANTER BEDS REQUIRE UNDUE THE IRRIGATED ELEVATED PLANTER BEDS REQUIRE UNDUE ATTENTION TO PREVENT VISIBILITY FROM EXTERIOR REEAS, WANTOWN AS WELL AS DAMAGE TO THE LIVING STRUCTURE.	CONTRACTOR SHALL CONSULT NOTES BY STRUCTURAL ENGINEER IN ADDITION TO THESE NOTES	ZONE 38 AND 14 - RINK EGALAL SIZED HOPE CHETRAL LINE ALLONG DEANIN LINE FROM PLANTER AND UP INTO PLANTER THROUGH PLANTER DRAWA WAS LINER. THE OFF LATER SERVIN OF SON WRAP PLANTER DRAWA AND LINER. THE OPENINGES SERVIN DE MITTER THE OFFICE OFFICE SERVINGES	TOBING, CACITION TO ENSURE TO STATE TO SECURE AT ZONE #12. RUN HIDPE ALONG BACK SIDE OF A POST TO DECK JOIST	LEVIEL. THE TO ADJACENT PLANTERS VIA JOISTS OR BEAM KEEPING PIPE INVISIBLE FROM LAKE SIDE VIEWS - DO NOT PENETRATE STRUCTURE ALMBRERS - RUN HOPE THROUGH DRAIN HOLES AND TO FCO TUBE AS ABOVE.
YMARO! ZONE# DESCRIPTION	,	PERMANENT - TOP OF SLOPE I REES AND SHRUBS	2 TEMPORARY / INTERMITTENT - SEED ESTABLISHMENT AND MAINTENANCE	3 TEMPORARY / INTERMITTENT - SEED ESTABLISHMENT AND MAINTENANCE	4 PERMANENT - GROUNDCOVER MAINTENANCE	5 PERMANENT - GROUNDCOVER MAINTENANCE	6 PERMANENT - GROUNDCOVER MAINTENANCE	7 TEMPORARY / INTERMITTENT - SEED ESTABLISHMENT AND MAINTENANCE	NO HATCH 8 PERMANENT - SHRUB RINGS WITHIN ZONES 4, 6 AND 7	9 PERMANENT - GROUNDCOVER MAINTENANCE	10 TEMPORARY / INTERMITTENT - SEED ESTABLISHMENT AND MAINTENANCE	11 PERMANENT - TREE, SHRUB, GROUNDCOVER MAINTENANCE, ELEVATED BED	12 TEMPORARY / INTERMITTENT - SEED ESTABLISHMENT AND MAINTENANCE	13 PERMANENT - ELEVATED BED - LOW FLOW - SEE SPECIAL INSTALLATION NOTE	14 PERMANENT - ELEVATED PLANTERS - LOW FLOW - SEE SPECIAL INSTALL NOTE	IRRIGATION NOTES	INSTALLING CONTRACTOR SHALL VERIFY ALL DIMENSIONS AND AREAS PRIOR TO START OF LOOB. INTERIT IS FOR PULL COVERAGE OF CANATING, NOTIFY LANDSCAPE ARCHITECT OF ANY DISCREPANCIES	PRIOR TO TRENCHING.		 ALL MATERIALS STALL BE NEW AND IN PERFECT CONDITION. NO DEVIATIONS FROM THE SPECIFICATIONS WILL BE ALLOWED WITHOUT PRIOR WRITTEN APPROVAL OF LANDSCAPE ARCHITECT OR OWNER. 	CONTRACTOR IS INVITED TO OFFER SUBSTITUTIONS AND/OR CHANGES FOR CONSIDERATION BY LANDSCAPE ARCHITECT OR CHANGE			RECOMMENDED BY THE PIPE MANUFACTURES TO MAKE TAZSITO PIPE JOINTS. ALLOW 15 MINUTES SET-UP CURING TIME BEFORE MOVING ON HANDLING, AND 24 HOURS CURING TIME BEFORE WATER IS.	PLACED IN PVC PIPE, CENTER LOAD PIPE WITH A SMALL MANUNI OF BACKFILL TO PREVENT ARCHING AND WHIPPING UNDER PRESSURE.	WHERE MORE THAN ONE PIPE IS INSTALLED IN A TRENCH, PLACE PIPE, SIDE BY SIDE AA AMINIMUM OF 2" APART, WHERE SOIL CONDITIONS ARE ROCK? PLACE A4" LAYER OF FINE MATERIAL ON BOTTOM OF	TRENCH PRIOR TO INSTALLATION OF PIPE.	ALL VALVES SHALL BE BELOW GRADE IN CARRON POLY-PLASTIC VALVE BOXES, OR ECULAL, SIZE AS NEEDED FOR VALVE MANIFOLD. INSTALL VALVE BOXES IN PLANTERS WHENEVER POSSIBLE.	INSTALL ALL POP-UP SPRAY HEADS AT GRADE, 2" FROM WALKS AND CURBS AND 12" FROM WALLS. ALL LAWN SPRAY HEADS TO BE		SECURELY MOUNT CONTROLLER AS DIRECTED BY MANUFACTURER. COMPLETE ALL ELECTRICAL CONNECTIONS TO CONTROLLER. ALL CONTROL ON THE SHALL BE \$14 U.L. DIRECT BURAL, TAPE AND BUNDLE	EVERY 20' MAXIMUM. PLACE AT A MINIMUM DEFIH OF 16' INSTALLING IN COMMON TRENCHES WITH MAMININE WHENEVER POSSIBLE. NAMERE WARE CROSSES PAVING. ENCASE WARE IN A 6CH 40 PVC.	SLEEVE. FOR EXTRA STATIONS ON CONTROLLER, RUN ONE WRE FROM EACH REMAINING STATION 10 THE LAST VALVE ON THE MANILINE, LABEL AND LEAVE IN LAST VALVE BOX FOR FUTURE	ACCESS A T VALVES. BOTH WRES SHALL BE BROUGHT INTO VALVE BOX AND		 AFTER VALVES HAVE BEEN INSTALLED, TEST ALL MAINLINES FOR LEARS AT FULL LINE PRESSURE FOR A PERIOD OF TWO HOURS WITH COUPLINGS EXPOSED AND PIPE SECTIONS CENTER LOADED. BEFORE 	TESTIVE, SHLL LINE WITH WATER FOR AT LEAST 24 MOURS. PROVISIONS SHALL BE MADE FOR THOROUGHLY BLEEDING THE LINE OF AIR AND DEBRIS. CORRECT ALL DEFECTS AND RETEST.	11. ALL EXCAVATIONS SHALL BE BACKFILLED WITH FINE MATERIAL TO 4" ABOVE CROWN OF PIPE AND TAMPED. THEN FILL WITH BARTH AND ABOVE CROWN OF DATE AND THE STATE SHALL WITH AND CHANGE OF BATTER SHALL WITH SHALL WITH SHALL WITH SHALL WITH SHALL WITH SHALL	TAMP. ALL KENNING SONDTION. LOST WITH ADJOINING SONDE AND IN A FIRM UNYILDING CONDITION. ANY SUBSEQUENT SETTLING SHALL BE CORRECTED BY THE CONTRACTOR.
CYMEN			Hamiltonian Control				Constitution of the Consti		NO HATO	Control of the Contro			experimentally (s	de de la		IRRIG	1. INST			3. ALL DEV	CON	4. MAIN	GRA	AEC JUNIO OR		5. WHS		6. ALL	7. INST	INST.	OEO C	EVE INV	STE STE				AND THE PROPERTY OF THE PROPER	11. ALI ABC	W. Y







WSUP20-0020 **EXHIBIT I**



itchfield

 W. Leokeld, RLA. ASLA. STT.
 P.O. Box 6405
 Kelchum, ID. 83340
 Phone: 208/913.0555
 roke@Litchfeld-DC.com California License 84197 Novada License 8429 Idaha License 816881

TREES AND SHRUBS PLANTED IN THE SPRINGEARLY FALL SHALL RECEIVE OOME APPLICATION OF FAST RELEASE FERTILIZER. APPLIED AT A RAITE OF 200 POUNDS PER ACRE. MAINTENANCE FERTILIZING SHALL BE LIMITED TO WHEN PLANTS SHOW INDICATIONS OF NUTRIENT DEFICIENCY, RAKE IN LIGHTLY. THE USE OF AMMONIUM NITRATE IS PROHIBITED.



AREAS TO BE SEEDED SHALL BE SCARIFIED TO THE DEPTH OF 2-4 INCHES USING A SERRATED WING BLADE ATTACHED TO THE SIDE OF A BULLDOZEF OR A SPIKED-TOOTHED HARROW.

FERTILIZER USE IN THE EROSION CONTROL AREAS SUCH AS SWALES, BACKSHORE AREAS AND SHOREZONE AREAS SHALL NOT BE USED EXCEPT AS OUTLINED IN THE TRPA CODE OF ORDINANCES SECTION 81.7.A.

REVEGETATION NOTES

ALL BARE EARTH AND COMPACTED AREAS SHALL BE REVEGETATED. AREAS SHALL BE REPED AND SCARINED TO A DEPTH OF SIX INCHES. SEED AND APPROVED TOPSOLL SHALL BE MIXED TOGETHER AND TILLED INTO THE SLOPE.

SEE SHEET LP-4.1 FOR SEED FORMULAS AND RATES

AROUN SOOTHALL

THE COMPLETE, CONSTRUCT, WATER RETENTION BERN
ATHER TO CARACTER, CONSTRUCT AND ATHER STORY
ATHER OF PERSON AND ATHER STORY
ATHER OF PERSON AND ATHER STORY
ATHER OF PERSON AND ATHER STORY
ATHER STORY AND ATHER ATHER STORY
ATHER ATHER ATHER ATHER STORY
ATHER ATHER ATHER STORY
ATHER ATHER ATHER ATHER STORY
ATHER ATHER ATHER ATHER STORY
ATHER ATHER ATHER ATHER ATHER ATHER ATHER
ATHER ATHER ATHER ATHER ATHER ATHER ATHER
ATHER ATHER ATHER ATHER ATHER ATHER ATHER
ATHER ATHER
ATHER ATHER
ATHER
ATHER
ATHER
ATHER
ATHER
ATHER
ATHER
ATHER
ATHER
ATHER
ATHER
ATHER
ATHER
ATHER
ATHER
ATHER
ATHER
ATHER
ATHER
ATHER
ATHER
ATHER
ATHER
ATHER
ATHER
ATHER
ATHER
ATHER
ATHER
ATHER
ATHER
ATHER
ATHER
ATHER
ATHER
ATHER
ATHER
ATHER
ATHER
ATHER
ATHER
ATHER
ATHER
ATHER
ATHER
ATHER
ATHER
ATHER
ATHER
ATHER
ATHER
ATHER
ATHER
ATHER
ATHER
ATHER
ATHER
ATHER
ATHER
ATHER
ATHER
ATHER
ATHER
ATHER
ATHER
ATHER
ATHER
ATHER
ATHER
ATHER
ATHER
ATHER
ATHER
ATHER
ATHER
ATHER
ATHER
ATHER
ATHER
ATHER
ATHER
ATHER
ATHER
ATHER
ATHER
ATHER
ATHER
ATHER
ATHER
ATHER
ATHER
ATHER
ATHER
ATHER
ATHER
ATHER
ATHER
ATHER
ATHER
ATHER
ATHER
ATHER
ATHER
ATHER
ATHER
ATHER
ATHER
ATHER
ATHER
ATHER
ATHER
ATHER
ATHER
ATHER
ATHER
ATHER
ATHER
ATHER
ATHER
ATHER
ATHER
ATHER
ATHER
ATHER
ATHER
ATHER
ATHER
ATHER
ATHER
ATHER
ATHER
ATHER
ATHER
ATHER
ATHER
ATHER
ATHER
ATHER
ATHER
ATHER
ATHER
ATHER
ATHER
ATHER
ATHER
ATHER
ATHER
ATHER
ATHER
ATHER
ATHER
ATHER
ATHER
ATHER
ATHER
ATHER
ATHER
ATHER
ATHER
ATHER
ATHER
ATHER
ATHER
ATHER
ATHER
ATHER
ATHER
ATHER
ATHER
ATHER
ATHER
ATHER
ATHER
ATHER
ATHER
ATHER
ATHER
ATHER
ATHER
ATHER
ATHER
ATHER
ATHER
ATHER
ATHER
ATHER
ATHER
ATHER
ATHER
ATHER
ATHER
ATHER
ATHER
ATHER
ATHER
ATHER
ATHER
ATHER
ATHER
ATHER
ATHER
ATHER
ATHER
ATHER
ATHER
ATHER
ATHER
ATHER
ATHER
ATHER
ATHER
ATHER
ATHER
ATHER
ATHER
ATHER
ATHER
ATHER
ATHER
ATHER
ATHER
ATHER
ATHER
ATHER
ATHER
ATHER
ATHER
ATHER
ATHER
ATHER
ATHER
ATHER
ATHER
ATHER
ATHER
ATHER
ATHER
ATHER
ATHER
ATHER
ATHER
ATHER
ATHER
ATHER
ATHER
ATHER
ATHER
ATHER
ATHER
ATHER
ATHER
ATHER
ATHER
ATHER
ATHER
ATHER
ATHER
ATH

던 12

S. SWALL BE FRANCE, ERMBLE AND FREE OF GROOGEL HAGGET THAN Y.

S. NOXIGIS MEDI SEEDS OR EXTRANEOUS MATTER. TO 8'OIL.

ED TO SITE SHALL HAVE AGOINT RANGE OF HIS 0.TO 7.1 AND SHALL NOT LESS THAN 15'A GROANG MATTER.

IN AFTERING ALCHA MET THE LIFEL OF THE OF RECORDIAL. NEURS HAVE SEED THAN THE MENOR HERSEND THAN SEED SEED THAN THE SEED SHALL BE PRESSED.

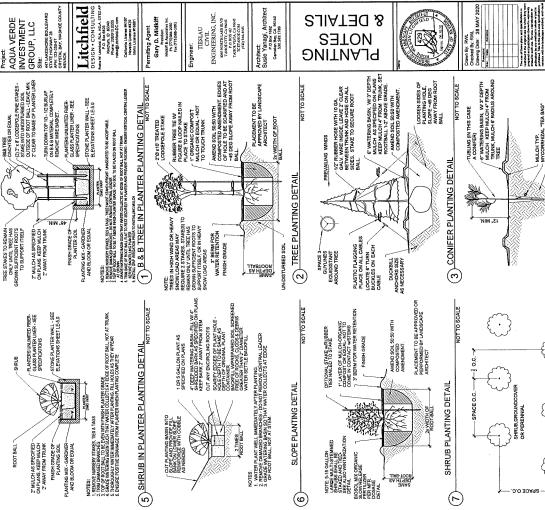
'AGS SHALL BE REMOVED FROM PLANTS. SOIL IMPROVEMENT NOTES FOR AMENDMENT AND TOP DRESSING

THE CONTRIBUTION AND CONTRIBUTION OF THE LET HOUSE THAN INDICATE THAN INDICATE AND CONTRIBUTION OF THE AREA OF THAN OR WITH A SIGNATURE AND TAKEN OF THE AREA OF WITH A BLOWER AND TAKEN FOR THE SIGNATURE AND THAN THE SIGNATURE AND TAKEN OF WITH A BLOWER AND TAKEN OF THAN THE SIGNATURE AND THE SIGNATURE AND THE SIGNATURE AND THAN THE SIGNATURE AND THE

DUE TO THE EXTREMELY STEEP NATURE OF THIS SITE IT IS RECUIRED TO TRORIEY ALL SEEDED AND/OR MECHANICALLY STABILIZE UTILIZING ONE OF TWO METHODS DETAILED ON SHEET LSA.11.

SEED REVEGATED AREAS SHALL BE WATERED REGULARLY FOR TWO MINIMUM GROWING SEASONS WITH AN AUTOMATED IRRIGATION SYSTEM.

CONTROL OF THE SITE IS PROHEITED EXCEPT AS NOTED ON THE SITE PLANS BOLLER RETAINAND AT LONGEST HOOF SSTEEN IS UNDERDED TO THALFORD THE ALMING BOARD OF SHEEN SHEED ON THAT CHARLES THE STEEN SHEEN SHE



& DETAILS

PLANTING NOTES

LP-4.2

NOTES AND DETAILS

PLANTING

